Aggregate Nearest Neighbor Queries in Road Networks

Man Lung Yiu, Nikos Mamoulis, and Dimitris Papadias

Abstract—Aggregate nearest neighbor queries return the object that minimizes an aggregate distance function with respect to a set of query points. Consider, for example, several users at specific locations (query points) that want to find the restaurant (data point), which leads to the minimum sum of distances that they have to travel in order to meet. We study the processing of such queries for the case where the position and accessibility of spatial objects are constrained by spatial (e.g., road) networks. We consider alternative aggregate functions and techniques that utilize Euclidean distance bounds, spatial access methods, and/or network distance materialization structures. Our algorithms are experimentally evaluated with synthetic and real data. The results show that their relative performance depends on the problem characteristics.

Index Terms—Query processing, spatial databases, spatial databases and GIS, location-dependent and sensitive.

1 Introduction

In many applications that manage spatial data (e.g., location-based services), the position and accessibility of spatial objects are constrained by spatial networks. In such cases, the actual distance between two objects corresponds to the length of the shortest path connecting them in the network. Recently, there has been an increasing interest in processing nearest neighbor queries over road networks [7], [12], [14], [17]. Given a set P of interesting objects (e.g., facilities) and a location q, the nearest neighbor query returns the nearest object of q in P. Formally, the query retrieves a point $p \in P$, such that $d(p,q) \leq d(p',q), \forall p' \in P$, where d() is a distance function (i.e., the network distance in our setting).

In this paper, we study an interesting generalization of nearest neighbor search. Given a set P of interesting objects, a set Q of query points, and an aggregate function f (e.g., sum, max) an aggregate nearest neighbor (ANN) query retrieves the object p in P, such that $f\{d(p,q_i), \forall q_i \in Q\}$ is minimized. Consider the example of Fig. 1, where a set of interesting objects $P = \{p_1, p_2, p_3, p_4\}$ (e.g., restaurants) and a set of query points $Q = \{q_1, q_2\}$ (e.g., users) lie on the edges of a road network. The numbers on the edges represent travel cost (in terms of distance, time, etc.). An ANN with f = sum as aggregate function retrieves the point $p_i \in P$ that minimizes the total cost required by q_1, q_2 to meet at p_i when traveling along network edges. The result of this ANN query is p_3 with aggregate distance (6+4+4)+(1+1)=16. Another important aggregate function is $f = \max$, which minimizes the maximum (as

Manuscript received 20 May 2004; revised 27 Nov. 2004; accepted 24 Jan. 2005; published online 20 Apr. 2005.

For information on obtaining reprints of this article, please send e-mail to: tkde@computer.org, and reference IEEECS Log Number TKDE-0146-0504.

opposed to the total) distance traveled by any user. For instance, assume that the costs of the network edges correspond to travel time and the two users want to meet as fast as possible at a restaurant p_i . The result of this ANN query is object p_1 with $\max\{d(p_1, q_i)\} = d(p_1, q_1) = 12$.

ANN queries are a natural way to express requests by groups of mobile users who want to optimize their routes according to an aggregate function applying on the traveling distances. Apart from the meeting-restaurant example, other application instances include 1) establishing a meeting station for members of a new church based on its distances from their homes and 2) selecting the location of a touristic office based on its distances to attractions in a city. ANN queries are important in geographic information systems, location-based services, navigation systems, mobile computing systems, and data mining (e.g., clustering objects in a road network [19]).

The contributions of the paper can be summarized as follows:

- We propose and solve ANN query processing in the context of large road networks. To the best of our knowledge, this constitutes the first comprehensive study on this important problem.
- We develop three methods for ANN queries, utilizing connectivity information (preserved by the network) and spatial locality. The first algorithm can be applied when the Euclidean distance between any two network nodes lower bounds their network distance. It incrementally retrieves Euclidean ANN using a spatial index (R-tree) and then computes their aggregate network distance until the query results are guaranteed to be found. We also propose two adaptations of top-k algorithms for this problem based on the observation that ANN queries combine distances from multiple sources (and, therefore, they can be thought of as top-k queries [3]).
- We conduct an extensive experimental study to evaluate the efficiency of the proposed algorithms

M.L. Yiu and N. Mamoulis are with the Department of Computer Science, University of Hong Kong, Pokfulam Road, Hong Kong. E-mail: {mlyiu2, nikos}@cs.hku.hk.

D. Papadias is with the Department of Computer Science, Hong Kong University of Science and Technology, Clear Water Bay, Hong Kong. E-mail: dimitris@cs.ust.hk.

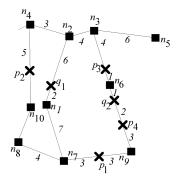


Fig. 1. Example of ANN queries.

on real road networks for various problem characteristics. In addition, we explore the efficiency of the proposed algorithms in the presence of data structures that materialize shortest path distances between network nodes. The results show that the best technique depends on the problem input (e.g., underlying network, edge weights, aggregate function).

The rest of the paper is organized as follows: Section 2 defines the problem and discusses related work. Sections 3 and 4 present our methodology. Section 5 discusses interesting variants of ANN queries. The proposed methods are experimentally compared in Section 6. Finally, Section 7 concludes the paper.

2 DEFINITIONS AND BACKGROUND

We first present the network distance definitions that we follow throughout the paper. Then, we overview related work on shortest path algorithms, distance materialization, nearest neighbor search, and top-k queries.

2.1 Problem Definition

A *network* is an undirected weighted graph G = (V, E, W)where V is the set of vertices (i.e., nodes), E is the set of edges, and $W: E \to \mathbb{R}^+$ associates each edge to a positive real number (i.e., the weight or cost of the edge). Interesting objects (i.e., data points) are located on edges $e \in E$. The position of an object p lying on the edge (n_i, n_i) can be expressed by the triplet $\langle n_i, n_j, pos \rangle$, where $pos \in [0, W(e)]$ is the distance of p from node n_i . To ensure that the location of the object is expressed unambiguously by one triplet, we require that $n_i < n_i$ (assuming a total ordering of node labels). Fig. 2 shows an example of a network, where nodes are denoted by squares and every edge is associated with a distance label. Each object (denoted by a cross) lies on exactly one edge. For instance, p_2 lies on (n_1, n_3) and it is 1.0 units away from n_1 along the edge. Therefore, its position can be expressed by $\langle n_1, n_3, 1.0 \rangle$.

Let p_i and p_j be two points at $\langle n_a, n_b, pos_{p_i} \rangle$ and $\langle n_c, n_d, pos_{p_j} \rangle$, respectively. If $n_a = n_c$ and $n_b = n_d$ (i.e., p_i and p_j lie on the same edge), the *direct distance* $d_L(p_i, p_j)$ between p_i and p_j is defined as $|pos_{p_i} - pos_{p_j}|$; otherwise, it

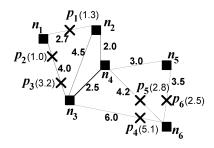


Fig. 2. Example of a spatial network.

is ∞ . For instance, in Fig. 2, $d_L(p_2, p_3) = 2.2$ (the points lie on the same edge) and $d_L(p_2, p_1) = \infty$. The direct distance between a point and a network node is defined only when the point lies on an edge adjacent to the node. Given a point p with position $\langle n_a, n_b, pos_p \rangle$, the direct distance $d_L(p, n_a)$ between p and n_a is pos_p . Similarly, the direct distance $d_L(p, n_b)$ is $W(n_a, n_b) - pos_p$. For example, $d_L(p_1, n_1) = 1.3$ and $d_L(p_1, n_2) = 2.7 - 1.3 = 1.4$. Notice that the direct distance of two points on the same edge is not necessarily the shortest distance between them. For instance, consider an edge (n_x, n_y) with $W(n_x, n_y) = 10$ and assume that n_x and n_y are connected to n_z such that $W(n_x, n_z) = 2$ and $W(n_z, n_y) = 2$. For points $p_i = \langle n_x, n_y, 1.0 \rangle$ and $p_j = \langle n_x, n_y, 1.0 \rangle$ $n_y, 9.0$, $d_L(p_i, p_j) = 8$, whereas the distance of the path from p_i to p_j via n_x , n_z , and n_y is 1+2+2+1=6. We assume that the edges are bidirectional and that the direct distance is symmetric, i.e., $d_L(p_i, p_i) = d_L(p_i, p_i)$ and $d_L(p, n_i) =$

The *network distance* $d(n_i, n_j)$ of nodes n_i and n_j is defined as the minimum sum of weights of any path between them. In Fig. 2, $d(n_2, n_6) = 6.2$. Given points p_i and p_j , where p_i lies on edge (n_a, n_b) and p_j lies on the edge (n_c, n_d) , the *network distance* $d(p_i, p_j)$ can be computed as $\min_{x \in \{a,b\}, y \in \{c,d\}} (d_L(p_i, n_x) + d(n_x, n_y) + d_L(n_y, p_j))$ if p_i and p_j lie on different edges; otherwise, $d(p_i, p_j)$ is the minimum of the previous quantity and $d_L(p_i, p_j)$. The network distance is symmetric and satisfies the triangular inequality $d(p_i, p_j) \leq d(p_i, p_k) + d(p_k, p_j)$ (because $d(p_i, p_j)$ is the shortest distance between p_i and p_j).

Let p be a point and Q be a set of query points that lie on the network. Then, an aggregate network distance function $d_{agg}(p,Q)$ is defined as $agg\{d(q_i,p), \forall q_i \in Q\}$, where agg is an aggregate function that applies on sets of numbers (e.g., sum, max, etc.); $d_{agg}(p,Q)$ is monotone if

$$\forall p, p' \ (\forall q_i \in Q, d(p, q_i) \ge d(p', q_i)) \Rightarrow d_{aqq}(p, Q) \ge d_{aqq}(p', Q).$$

In this paper, we only consider monotone functions. We call each $d(p,q_i)$ a component distance (implying the query component q_i). Two popular aggregate functions are $d_{sum}(p,Q) = \sum_{\forall q_i \in Q} d(p,q_i)$ and $d_{max}(p,Q) = \max_{\forall q_i \in Q} d(p,q_i)$. For instance, in Fig. 1, for $Q = \{q_1,q_2\}$, $d_{sum}(p_1,Q) = 20$, and $d_{max}(p_1,Q) = 12$.

Given a set of *query points Q*, a set of *interesting objects P* (P and Q are located on the network), and an aggregate distance function $d_{agg}(p,Q)$, an aggregate k-nearest neighbor query k- $ANN_{agg}(P,Q)$ retrieves $S \subset P$ such that |S| = k and $d_{agg}(p,Q) \le d_{agg}(p',Q), \forall p \in S, p' \in P - S$ for some k < |P|, e.g., in Fig. 1, for $Q = \{q_1,q_2\}$, 1- $ANN_{sum}(P,Q) = \{p_3\}$ (with

^{1.} In real-life problems, some objects may not lie on edges of the network. In such cases, we assume that the object is represented by the closest position on the network [12]. If a data point is on the intersection of multiple edges (i.e., on a network node), it may have multiple equivalent representations out of which only one is stored.

 $d_{sum}(p_3,Q)=16$). Although ANN queries can have multiple results with the same quality, only one of them is reported for simplicity.

2.2 Related Work

Our problem is closely related to shortest path computation in large graphs. Given a source n_s and a destination node n_d , Dijkstra's algorithm [2] expands the network from n_s until n_d is reached. A priority queue H is used to organize the neighbors of the nodes found so far, so that intermediate nodes from n_s to n_d are visited in increasing order of their distances from n_s . A shortcoming of the algorithm is that it may visit many nodes far from the shortest path. A* search (e.g., see [15]) alleviates this effect using lower distance bounds. Assume that the Euclidean distance $d^{\mathcal{E}}(n_i, n_j)$ lower-bounds the network distance $d(n_i, n_i)$. A* organizes the nodes n_i to be visited by $L_d(n_i) = d(n_s, n_i) + d^{\mathcal{E}}(n_i, n_d)$. $L_d(n_i)$ restricts the shortest path distance from n_s to n_d , via n_i . The node with the minimum $L_d(n_i)$ is visited next and its neighbors are added on the heap H. The process continues until the destination node n_d is popped from H.

Shortest path search can be accelerated by materializing the network distance between every pair of nodes. The high storage cost of fully materialized distances makes this approach infeasible even for networks of moderate sizes. For instance, for a graph of |V| = 100K nodes, we need to store $|V|(|V|-1)/2 \cong 5 \times 10^9$ distances. HiTi [9] and HEPV [8] avoid the extreme space requirements by partial materialization. HiTi first partitions the network into subgraphs that are small enough to fit in memory. These subgraphs can be abstracted as network nodes which are recursively grouped at the higher level. At each level, all the edges that connect boundary nodes of different subgraphs at the lower level are explicitly stored together with the corresponding distance. To compute a shortest path distance between two given nodes, it suffices to find the most detailed subgraphs that contain the nodes and use the materialized information stored in higher-level nodes of the two search paths. HEPV performs a similar hierarchical partitioning but precomputes and stores more network distances.

ANN queries are also closely related to nearest neighbor search and related forms of spatial information processing over networks. Papadias et al. [12] propose a storage scheme for objects that lie on a network, as well as algorithms for range selections, nearest neighbor queries, and distance joins. The Euclidean distance is employed (like in A* search) to guide search and prune parts of the network. In addition, R-trees are used to efficiently compute Euclidean distance bounds. Shahabi et al. [14] transform the spatial network to a high-dimensional space and use simple distance functions to approximate the network distance. However, the query results are only approximate and the storage overhead is high, so that the method cannot handle large networks. Jensen et al. [7] discuss nearest neighbor queries for objects moving in a network. Shekhar and Yoo [17] study the problem of finding nearest neighbors along a given route instead from a single query point. Huang et al. [5] propose methods for solving shortest path queries with spatial constraints.

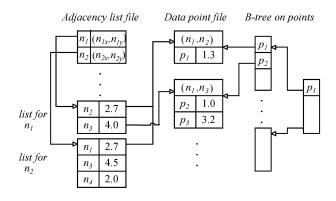


Fig. 3. Disk-based storage representation.

Papadias et al. [11] solve ANN queries considering only Euclidean distance and the sum function. The methods proposed there utilize R-trees and distance bounds to converge to the result, by minimizing the I/O and computational cost. In this paper, we study the problem considering the network distance and additional aggregate functions. Our work is essentially different due to the nontrivial computation of the network distances. For instance, given a point p on the plane and a set of query objects Q, it takes O(|Q|) time to compute the aggregate Euclidean distance from p to Q. On the other hand, the aggregate network distance requires expensive network traversal.

Finally, since our techniques aggregate distances from multiple sources, they are related to top-k queries [3]. Consider a database that contains multiple orderings for a given set P of objects (e.g., images) with respect to their similarity to a query object q based on different criteria (e.g., color, texture). For example, ordering O_1 could rank the objects in P based on color similarity with q and O_2 could rank them based on texture similarity with q. The top-k query retrieves the k objects with the maximal aggregate similarity to q. We can express ANN queries as top-k queries by sorting the objects in P based on their distances from each $q_i \in Q$ and then combine the sorted streams to derive the final result.

3 STORAGE AND DISTANCE COMPUTATION

Before presenting our techniques for processing ANN queries, we briefly describe the storage architecture for the network. Next, we show how to compute aggregate distances of points on network edges. Finally, we propose a transformation that allows the application of Euclidean distance bounds for pruning the search space.

3.1 Disk-Based Storage of the Network

We use a disk-based storage model that groups network nodes based on their connectivity and distance, as in [12], [16], [19]. Fig. 3 contains a graphical illustration of the files and indexes for the network of Fig. 2. Adjacency lists and points are stored in two separate flat files. The header of the adjacency list file contains, for each node n, a pointer to the corresponding list. Furthermore, recall that the A^* algorithm requires computation of the Euclidean distance between network nodes. For this purpose, the header also

stores the coordinates of n. The adjacency list of n keeps the neighboring nodes of n together with their edge weight. Points on the same edge (n_x, n_y) form a *point group* and are kept together in the file for data points. In addition, this file stores the node ids n_x , n_y and the direct distance $d_L(p, n_x)$ of every point on (n_x, n_y) . Each edge in the adjacency list has a pointer to the corresponding *point group* (if any). In this way, network traversal algorithms can efficiently retrieve the points on the adjacent edges (and nodes) to a given node n. Finally, a sparse B^+ -tree is built on top of the *point file*. Thus, given a point p, we can efficiently find 1) the edge where p lies and 2) all other points on this edge.

An issue that deserves further clarification refers to the grouping of lists in the adjacency list file. In particular, the lists of neighboring nodes should be stored in the same disk-page in order to minimize the I/O cost during the graph traversal. Shekhar and Liu [16] and Woo and Yang [18] propose several methods for disk-based organization of network nodes and/or adjacency lists. However, these algorithms (based on graph partitioning) are complex and expensive. Instead, we follow a simple technique which, as we conjecture, should achieve similar performance. We first partition the graph using the spatial coordinates of the nodes (e.g., by a $c \times c$ grid) such that each partition fits in memory. For every partition, a random node n is first chosen and its adjacency list is written into the current disk page. The process is repeated for n's neighbors, i.e., the part of the network in the partition is traversed in a breadth-first manner, packing adjacency lists until the page is full. For the next page, breadth-first traversal is reinitialized for the next unpacked node in order, etc. In this way, nodes in the same page are close in the network with high probability.

Finally, some of the proposed algorithms require the efficient indexing of points based on their spatial coordinates and their clustering on the network edges. For this purpose, we may need to build an R-tree on top of the point file, as elaborated later.

3.2 Aggregate Distances on Edges

Given a network edge (n_x, n_y) and the component distances of n_x and n_y , we can compute $d_{agg}(p,Q)$ for each point on (n_x, n_y) . While solving ANN queries, it is useful to know the minimum possible $d_{agg}(p,Q)$ for any p on (n_x, n_y) , so that we can prune the edge if it cannot contain any better ANN (without accessing the point file). Toward this goal, we study the possible range of $d_{agg}(p,Q)$ as a function of $d(p,q_i)$, $\forall q_i \in Q$. We first discuss how $d(p, q_i)$ ranges depending on 1) whether q_i lies on (n_x, n_y) and 2) q_i 's distance from n_x and n_y . Consider, for example, a part of the network, as shown in Fig. 4a, and three query points q_1, q_2, q_3 . We have three distance distributions for $d(p,q_i)$, all of which are piecewise linear functions. In the first case, q_i is not on the edge and $d(n_y, q_i) = d(n_x, q_i) + W(n_x, n_y)$. In other words, the shortest path from q_i to n_y passes through n_x and the distance of any point p along (n_x, n_y) increases linearly and monotonically. In the example of Fig. 4a, q_1 corresponds to such a query point. In the symmetric case, $d(n_x, q_i) =$ $d(n_y, q_i) + W(n_x, n_y)$ and $d(p, q_i)$ linearly decreases. The second case applies when q_i lies on edge (n_x, n_y) (e.g., q_2), so that $d(p,q_i)$ first decreases and then increases linearly. Finally, the third case applies for $|d(n_y, q_i) - d(n_x, q_i)| <$

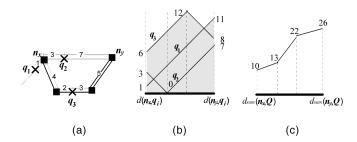


Fig. 4. $d_{agg}(p,Q)$ along edge (n_x,n_y) . (a) Network. (b) $d(p,q_i)$. (c) $d_{sum}(q,Q)$.

 $W(n_x,n_y)$ (e.g., q_3), where $d(p,q_i)$ first increases and then decreases linearly.

Thus, given an edge (n_x, n_y) and a set of query points Q, we can define a sequence of *split points* on (n_x, n_y) , consisting of the edge endpoints and the extrema of the second and third cases for each $q_i \in Q$. In Fig. 4b, the split points are denoted by the dotted lines. By using the split points, we can find the position on the edge that minimizes d_{sum} and d_{max} . Fig. 4c shows the distribution of $d_{sum}(p,Q)$ for our example. Note that the distance function between two adjacent split points can remain constant, increase, or decrease linearly. Therefore, the optimal location can be found by computing only the aggregate distances at the split points. $d_{max}(p,Q)$ along edge (n_x,n_y) corresponds to the upper contour of the shaded area in Fig. 4b.

3.3 Using Euclidean Bounds

If the edge weights are proportional to the Euclidean distance of the connected nodes, the network distance $d(n_i, n_j)$ between any pair of nodes is lower bounded by their Euclidean distance $d^{\mathcal{E}}(n_i, n_j)$. We can generalize this property for any pair of points on the network.

Lemma 1. Let G = (V, E, W) be a network such that, for each edge $(n_x, n_y) \in E$, $d^{\mathcal{E}}(n_x, n_y) \leq W(n_x, n_y)$. For any two points p, q on the network, $d^{\mathcal{E}}(p, q) \leq d(p, q)$.

Proof. The network distance d(p,q) is defined by the sum of weights along the shortest path from p to q. This quantity is no smaller than the sum of the Euclidean distances of the edges, which, in turn, is no smaller than $d^{\mathcal{E}}(p,q)$ (triangular inequality).

In addition, we can show that the Euclidean aggregate distance $d_{agg}^{\mathcal{E}}(p,Q)$ from a data point to a set of query points is a lower bound for the corresponding aggregate network distance $d_{agg}(p,Q)$. This property is used by our first ANN algorithm.

Lemma 2. Let G = (V, E, W) be a network such that, for each edge $(n_x, n_y) \in E$, $d^{\mathcal{E}}(n_x, n_y) \leq W(n_x, n_y)$. Let Q be a set of query points, p be a point on the network, and agg be a monotone aggregate function. The Euclidean aggregate distance $d^{\mathcal{E}}_{agg}(p, Q)$ is a lower bound of the network aggregate distance $d_{agg}(p, Q)$.

Proof. The lemma holds since $d^{\mathcal{E}}(p,q_i) \leq d(p,q_i)$ for each $q_i \in Q$ (by Lemma 1) and by the definition of monotone aggregate functions.

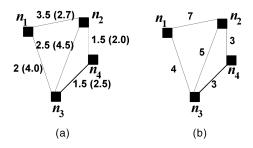


Fig. 5. Transformation of network weights. (a) Original network. (b) Transformed network.

Nevertheless, edge weights do not necessarily correspond to Euclidean distances between the connected nodes. For instance, consider a city road network, where weights indicate the cost of traveling along the corresponding road segments. Roads that cross tunnels or bridges are more expensive due to toll fees. As another example, assume that the weights reflect the time required to cross a road segment. In this case, traffic-congested roads have much higher weight than freeways of the same length.

We deal with networks of arbitrary weights by normalizing them so that 1) for each edge $(n_x, n_y) \in E$, $d^{\varepsilon}(n_x, n_y) \leq W(n_x, n_y)$, 2) the correctness of shortest path and nearest neighbor computations is not affected by the change, and 3) the Euclidean distance lower bounds are as tight as possible. This normalization is based on the scaling ratio defined as: $r = \max\{\frac{d^{\mathcal{E}}(n_x,n_y)}{W(n_x,n_y)}, \forall (n_x,n_y) \in E\}.$ Fig. 5a shows an example of a network. The edges are tagged by weights, followed by the Euclidean distance between the corresponding nodes enclosed in parentheses. Note that the weights of the network are not proportional to the Euclidean distances. First, we compute $r=\max\{rac{d^{\mathcal{E}}(n_x,n_y)}{W(n_x,n_y)}\}=rac{d^{\mathcal{E}}(n_1,n_3)}{W(n_1,n_3)}=2$ and, then, we multiply all weights by r, resulting in the network of Fig. 5b. The shortest path between any pair of points on the network remains the same since all weights are multiplied by the same factor. In addition, the Euclidean distance bounds hold, permitting the application of Lemmas 1 and 2 by shortest path and (aggregate) nearest neighbor search algorithms. Note, however, that, if the Euclidean distance length of edges is not proportional to their weights, the Euclidean distance (after normalization) becomes a loose lower bound, degrading the performance of ANN search methods that use it, as we verify later.

4 ALGORITHMS FOR ANN QUERIES

Given a set of interesting points P and a set of query points Q on a network, a brute-force method to evaluate a $k\text{-}ANN_{agg}(P,Q)$ query is to traverse the network from each $q_i \in Q$, compute $d(p,q_i)$ for each $p \in P$ and, finally, sort the points in P to find those with the k smallest $d_{agg}(p,Q)$. This method is expensive since the entire network has to be traversed |Q| times. In this section, we propose three algorithms that solve ANN queries by effectively minimizing network traversal. The first one utilizes Euclidean lower bounds and an incremental Euclidean ANN method. The other two algorithms are motivated by aggregate top-k query processing techniques.

4.1 Incremental Euclidean Restriction (IER)

The Incremental Euclidean Restriction (IER) paradigm was first applied for conventional nearest neighbor queries in road networks [12]. Assume that we have a single query point q and we wish to find its NN in a set of points P, lying on a network. An R-tree that indexes P is used to incrementally retrieve the Euclidean nearest neighbors of q in P using the algorithm of [4]. For each point p retrieved, d(p,q) is computed using a shortest path algorithm. If the Euclidean distance $d^{\mathcal{E}}(p,q)$ of the next point p is larger than or equal to the network distance of the best NN found, IER terminates since (due to Lemma 1) no closer neighbor can be found. The IER ANN algorithm is based on this paradigm. Specifically, IER 1) incrementally retrieves points $p \in P$ based on their $d_{aqq}^{\mathcal{E}}(p,Q)$, 2) for each point p, it computes $d_{agg}(p,Q)$, and $\tilde{3}$) updates the result accordingly until the aggregate Euclidean distance of the next point exceeds the network aggregate distance of the NN. In addition, we apply two optimizations for avoiding redundant shortest path computations.

4.1.1 The Generic Algorithm

IER requires an incremental algorithm for Euclidean ANN search. The existing Euclidean ANN algorithms [11], however, are not incremental and focus exclusively on the $d_{sum}^{\mathcal{E}}$ aggregate distance function. Thus, we first propose a generalized, incremental technique that works for any monotone aggregate function. Let e be an entry of an R-tree that indexes P and e.B its minimum bounding box. Let $mindist(e,q_i)$ be the minimum Euclidean distance between e.B and q_i , reflecting the minimum possible distance of any point $p \in P$, indexed under e, from q_i . Given a monotone aggregate function agg, $d_{agg}^{\mathcal{E}}(e,Q)$ can be defined by $agg\{mindist(e,q_i), \forall q_i \in Q\}$. Now, we can prove the following lemma:

Lemma 3. Let Q be a set of query points and e an R-tree node entry. For any point p indexed under e, $d_{agg}^{\mathcal{E}}(e,Q) \leq d_{agg}^{\mathcal{E}}(p,Q)$ holds.

Proof. True, due to $mindist(e, q_i) \leq d^{\mathcal{E}}(p, q_i)$ and the fact that agg is monotone.

Based on Lemma 3, we can solve ANN queries in the Euclidean space as follows: Initially, all entries of the R-tree root are added to a heap H sorted on $d_{agg}^{\mathcal{E}}(e,Q)$. The top element e of H is dequeued. If it is a directory entry, then the corresponding R-tree node is accessed and its entries are added to H. If it is a point (i.e., leaf entry), it is returned as the next Euclidean ANN. Thus, this method allows us to incrementally retrieve points in ascending order of their aggregate Euclidean distance from Q.

Fig. 6 presents the pseudocode for network ANNs by combining the above method with the multistep processing framework [13]. IER retrieves Euclidean ANNs and computes their actual aggregate distance by shortest path queries (SPQs). The k-ANN set is updated and the process continues until the kth network ANN found so far has distance smaller than or equal to the Euclidean distance of the next entry from H. For SPQs, we apply A^* due to its superior performance compared to Dijkstra's algorithm. IER can output the network ANNs incrementally (i.e.,

```
Algorithm \mathbf{IER}(G,R,P,Q)
1. best\_dist:=\infty; H:=new priority queue;
2. for each entry e in root(R) enqueue(H, e, d_{aqq}^{\mathcal{E}}(e, Q));
3. while (notempty(H))
4.
      e := dequeue(H);
      if (d_{agg}^{\mathcal{E}}(e,Q) \geq best\_dist) then stop;
6.
      if (e \text{ is an object in } P) then
7.
        compute d_{aqq}(e,Q) using SPQs;
8.
        update best-k results and best\_dist if necessary;
9.
      else //e is a R-tree node
        for each entry e' in R–tree node pointed by e
10.
          enqueue(H, e', d_{aqq}^{\mathcal{E}}(e', Q));
11.
```

Fig. 6. The IER ANN algorithm.

without prior knowledge of k) by reinserting in H each point after computing its network aggregate distance. If the dequeued element from H is a point p whose network distance has already been computed, p is reported as the next NN.

For instance, assume that we want to find the $1\text{-}ANN_{sum}(P,Q)$ in the graph of Fig. 7a (let $Q=\{q_1,q_2\}$ and $P=\{p_1,p_2,p_3,p_4\}$) using IER. Fig. 7b shows the two leaf nodes of a 2-level R-tree that indexes P. Initially, the R-tree root entries are enqueued and $H=\{(M_2,5),(M_1,11)\}$. M_2 is then dequeued, its points are enqueued, and $H=\{(p_1,7),(p_3,8),(M_1,11)\}$. After p_1 is dequeued, IER applies SPQs to find its network distance and p_1 becomes the current ANN with $best_dist=10$. Next, p_3 is dequeued and, since $d_{sum}^{\mathcal{E}}(p_3,Q) < best_dist$, we compute its network distance $d_{sum}(p_3,Q) = 14 > best_dist$. Finally, M_1 is dequeued. Since $d_{sum}^{\mathcal{E}}(M_1,Q) = 11 \geq best_dist$, the algorithm terminates reporting p_1 as the ANN.

4.1.2 Optimizations of IER

If multiple points appear on an edge (n_x, n_y) , IER has to apply SPQs for n_x and n_y several times. In addition, each time a point p is popped from H, the point B^+ -tree of Fig. 3 must be accessed for finding the edge where p lies. In order to minimize the shortest path computations and avoid visiting the same edge multiple times, we apply the following optimization. Whenever a Euclidean ANN p is popped, $d_{agg}(p',Q)$ is computed for all points p' in the same point group as p. The effectiveness of this optimization requires a modification of the R-tree structure because whenever we access a data point, we also need to retrieve all the other points lying on the same edge. Thus, we first create, for each edge populated by some $p \in P$, a minimum bounding box containing all the data points on the edge. Then, the R-tree is built on these bounding boxes (instead on the data points).

As a motivation for the second optimization, note that all SPQs have a common set of source nodes (i.e., the query points Q). Thus, for each query point q_i , we can reuse information about network nodes visited by previous SPQs that originated from q_i . In particular, the network nodes (and their distances) discovered by every SPQ are stored in a hash table T_{q_i} . In addition, for each q_i , we maintain the heap contents so that the network expansion can continue from its previous state. Assume a new SPQ with source q_i

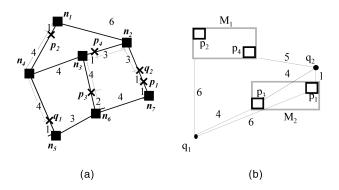


Fig. 7. ANN search example (a) Network. (b) Point R-tree.

and destination n_x . If n_x is in T_{q_i} , we directly use the network distance stored in T_{q_i} . Otherwise, we use the previous state of the A^* heap to resume search (by reordering heap entries on their lower bound distances to the new destination) until n_x has been reached (recording any newly visited nodes in T_{q_i}).

4.2 The Threshold Algorithm (TA)

Our second algorithm is based on the observation that the network traversal from each $q_i \in Q$ visits the nodes in increasing order of their distances from q_i . Thus, the *network node* with the minimum aggregate distance from Q can be found by 1) concurrently and incrementally expanding the network around each $q_i \in Q$ and 2) applying some top-k aggregate query processing technique [3] to guide and terminate the search when the k nodes with the minimum $d_{agg}(n,Q)$ are guaranteed to be found.

Note that there is a subtle difference between this problem and the ANN problem we study in this paper. The above method will derive the ANN only if V = P, i.e., the network nodes correspond to the points in P, but not in the general case, where points in P lie on (arbitrary) edges. Consider the network of Fig. 7a; even though n_6 minimizes $d_{sum}(P,Q)$, the ANN in P is p_1 , which is not close to n_6 . Therefore, we need extensions of top-k algorithms that consider the special nature of the problem.

The threshold algorithm (TA) takes its name from the corresponding technique used for top-k queries [3]. Fig. 8 shows the pseudocode of TA. For each query point q_i , TA first computes $d_{agg}(p,Q)$ for all points on the edge (n_x,n_y) containing q_i . In addition, n_x and n_y are added to a heap H that stores triplets $(n_x,d(q_i,n_x),q_i)$. H keeps nodes n_x visited by some q_i ordered on $d(q_i,n_x)$. Thus, its top element corresponds to the next nearest node from any q_i . TA iteratively pops nodes from H, computes $d_{agg}(p,Q)$ on their adjacent edges, and adds their adjacent nodes to H (if they have not been visited from the same q_i before). During the process, a set of k-ANNs retrieved so far is maintained.

Let $best_dist$ be the distance of the kth ANN found. TA terminates when the next node popped from H has distance larger than or equal to a threshold θ . $\theta = \frac{best_dist}{|Q|}$ for d_{sum} and $\theta = best_dist$ for d_{max} . If this condition is met, then no unexamined edge can contain better solutions, as guaranteed by the following lemma:

Lemma 4. Let (n_x, n_y) be an edge that does not contain any point $q_i \in Q$. For any $\theta \ge 0$, if $\forall q_i \in Q$, $(d(n_x, q_i) \ge \theta \land$

```
Algorithm \mathbf{TA}(G,P,Q)
1. best\_dist:=\infty; H:=new priority queue;
2. for each query point q_i \in Q
     let q_i lie on the edge (n_x, n_y);
3.
4.
     if (n_x, n_y) is populated then
5.
       compute d_{agg}(p,Q) by SPQ for all p on (n_x, n_y);
       update best-k results (and best\_dist) if necessary;
6.
7.
     create new queue entries B_x, B_y;
     B_x.node:=n_x; B_x.qid:=q_i; B_x.dist:=d_L(q_i, n_x);
8.
9.
     B_y.node:=n_y; B_y.qid:=q_i; B_y.dist:=d_L(q_i, n_y);
10.
     enqueue(H, B_x); enqueue(H, B_y);
11. while (notempty(H))
12. B := dequeue(H);
     if B.dist \ge \theta then terminate;
13.
     if (B.node \text{ not visited by } B.qid \text{ before}) then
14.
15.
       for each adjacent node n_z of B.node
         if (B.node, n_z) is populated and not checked then
16.
17.
            compute d_{agg}(p,Q) by SPQ for all p on (B.node, n_z);
18.
            update best-k results (and best\_dist) if necessary;
19.
         create a new queue entry B';
20.
          B'.node:=n_z; B'.id:=B.id;
21.
          B'.dist := B.dist + W(e(n_z, B.node));
22.
         enqueue(H, B');
```

Fig. 8. The threshold ANN algorithm.

```
d(n_y, q_i) \ge \theta), then \forall p on (n_x, n_y), d_{sum}(p, Q) \ge |Q| \cdot \theta, and d_{max}(p, Q) \ge \theta.
```

Proof. Since no q_i lies on (n_x, n_y) , the shortest path from each q_i to any p on the edge should be an extension of one of the shortest paths from q_i to n_x or from q_i to n_y . Thus, for each q_i , $d(p, q_i) \ge \min\{d(n_x, q_i), d(n_y, q_i)\} \ge \theta$ and, as a result, $d_{sum}(p, Q) \ge |Q| \cdot \theta$, $d_{max}(p, Q) \ge \theta$.

Consider the network of Fig. 7a and assume that we want to find the 1- $ANN_{sum}(P,Q)$ using TA. First, the edges where q_1 and q_2 lie are examined. Since edge (n_7, n_2) is populated, TA applies a SPQ (e.g., by using A^*) from q_1 to find $d(q_1, n_2)$ and $d(q_1, n_7)$. The aggregate distance of p_1 (on (n_7, n_2)) can be directly computed and p_1 becomes the current ANN with $best_dist = 10$. The threshold is $\theta = 5$ (best_dist/2). Now, the expansion heap is initialized to $H = \{(n_5, 1, q_1), (n_7, 2, q_2), (n_2, 3, q_2), (n_4, 4, q_1)\}$. Entries $(n_5,1,q_1)$ and $(n_7,2,q_2)$ are then popped in this order, not affecting the result since the (unexamined) edges adjacent to n_5 and n_7 are not populated. Thus, TA continues by popping n_2 , examining edge (n_2, n_3) , and rejecting p_4 with $d_{sum}(p_4,Q) > 10$. Next, entries $(n_4,4,q_1)$ and $(n_6,4,q_1)$ are popped and p_2 and p_3 are also rejected after computing their aggregate distances. TA finally terminates when entry $(n_6, 6, q_2)$ is dequeued since its distance is greater than θ .

TA uses the optimizations of IER to reduce redundant shortest path computations and to avoid multiple SPQs from the same query points. Furthermore, in order to minimize accesses to the point file, TA first computes $lb(n_x, n_y)$, a lower bound for any possible p on (n_x, n_y) , according to the methodology described in Section 3.2. If $lb(n_x, n_y) \geq best_dist$, the corresponding group of points does not need to be accessed.

```
Algorithm \mathbf{CE}(G,P,Q)
1. H:=new priority queue; best\_dist:=\infty; S:=\varnothing;
2. for each query point q_i \in Q
     let q_i lie on the edge (n_x, n_y);
     if (edge (n_x, n_y) is populated) then
5.
        add (n_x, n_y) to S;
6.
      create new queue entries B_x, B_y;
7.
      B_x.node:=n_x; B_x.qid:=q_i; B_x.dist:=d_L(q_i, n_x);
      B_y.node:=n_y; B_y.qid:=q_i; B_y.dist:=d_L(q_i, n_y);
      enqueue(H, B_x); enqueue(H, B_y);
10. while (notempty(H))
11.
     B := dequeue(H);
     if (S = \emptyset \land B.dist > \theta) then terminate;
12.
      if (B.node not visited by B.qid before) then
13.
14.
        for each adjacent node n_z of B.node
15.
          if (n_z \text{ not visited by } B.qid \text{ before}) then
16.
            create a new queue entry B';
17.
            B'.node:=n_z; B'.qid:=B.qid;
18.
            B'.dist := B.dist + W(e(n_z, B.node));
19.
            enqueue(Q, B');
20.
          if (\forall q_i \in Q,
21.
              (B.node \text{ or } n_z \text{ have been visited by } q_i)
22.
               \vee (q_i \text{ on edge } (B.node, n_z))) \text{ then }
23.
            for each p \in (B.node, n_z) compute d_{agg}(p, Q)
24
               update best-k results (and best\_dist) if necessary;
25.
          if (edge (B.node, n_z) is populated) then
26.
            compute lb(B.node, n_z);
27.
            if lb(B.node, n_z) < best\_dist then
28.
               add (B.node, n_z) to S;
29.
            else if (B.node, n_z) in S;
              delete (B.node, n_z) from S;
```

Fig. 9. The concurrent expansion ANN algorithm.

4.3 Concurrent Expansion (CE)

The concurrent expansion (CE) algorithm is similar to TA in that it concurrently and incrementally expands the network around each $q_i \in Q$. However, unlike TA, it does not perform SPQs to compute all component distances $d(q_i, n_x)$ and $d(q_i, n_y)$ when a populated edge (n_x, n_y) is visited, but waits until the edge has been seen from all q_i during the concurrent expansion. Only then can CE derive the aggregate distance for any points on (n_x, n_y) . Thus, CE avoids shortest path computations, which can be expensive because they traverse network nodes in a less systematic way, incurring more random I/Os.

When a populated edge (n_x,n_y) is visited by CE, some component distances $d(q_i,n_x)$ and $d(q_i,n_y)$ might not be known yet. However, such an edge may contain solutions. For instance, in Fig. 7a, the ANN (point p_1) is near q_2 , but it is far from q_1 . Thus, CE maintains a set S of populated edges which have been visited and may contain data points with aggregate distance smaller than $best_dist$. Before CE can terminate, all edges in S have to be visited from all $q_i \in Q$ in order to compute $d_{agg}(p,Q)$ for each point p on them and verify whether p is in the k-ANN set.

Fig. 9 shows a pseudocode for CE. Initially, the nodes that form the edges where each q_i lies are pushed on a common heap H, labeled using the id of the corresponding query point (i.e., q_i) and organized based on their distance from it (lines 2-9). CE iteratively pops elements from H while the heap is not empty and a termination condition (to

be discussed shortly) is not met. After popping an entry n_x that has not been visited before from the same query point, CE visits all neighbors n_z of n_x and enqueues them in H (by adding $W(n_x,n_z)$ to n_x 's distance from its expansion source q_i). At the same time, it checks whether n_x or n_z have been visited from all query points q_i (lines 20-22). In this case, we can derive an aggregate distance for all points in P that lie on (n_x,n_z) . Thus, all $p \in P$ on (n_x,n_z) (if any) are visited and potentially added on the best k results found so far.

CE terminates if, at some point, we know that no better solution than the kth best so far can be found. This can happen when 1) $S = \emptyset$ and 2) the distance of the last popped node exceeds θ (the same threshold as TA). The first condition ensures that we have visited and eliminated all edges that may contain a better solution based on the (partial) component distances available. When we visit an adjacent edge (n_x, n_z) to the currently popped node n_x , we add it in S if it is populated and $lb(n_x, n_z)$, the lower aggregate distance bound of any point on it, is smaller than $best_dist$ (lines 25-28). $lb(n_x, n_z)$ is computed by the methodology described in Section 3.2; for each q_i , if n_x (n_z) has been visited by q_i , we use the actual $d(q_i, n_x)$ $(d(q_i, n_z))$, else we use a lower bound for $d(q_i, n_x)$ $(d(q_i, n_z))$, which is equal to the last distance popped from H (i.e., B.dist). If (n_x, n_z) is populated and already in S, but now $lb(n_x, n_z) \ge best_dist$, we remove it from S; no point in (n_x, n_z) can be in the k-ANN set (lines 29-30). Thus, S initially grows (when no best_dist is available) and later shrinks as the ANN bound becomes tighter. For all unvisited populated edges, we know that their end-nodes are further than θ from all query points. Thus, due to Lemma 4, they may not contain any points better than the current solution. When the two conditions are met, CE terminates with the correct results.

Let us see how CE finds the $1-ANN_{sum}(P,Q)$ in the graph of Fig. 7a. Network nodes are concurrently visited from different query points in ascending order of their component distance to the nearest query point. Thus, $(n_5,1,q_1), (n_7,2,q_2), (n_2,3,q_2), \text{ and } (n_4,4,q_1) \text{ are dequeued}$ from H in this order; first, n_5 will be visited (from q_1), then n_7 (from q_2), etc. n_7 , n_2 , and n_4 will add to Spopulated edges (n_2, n_7) , (n_2, n_3) , and (n_1, n_4) , respectively, since currently $best_dist = \infty$. Next, $(n_6, 4, q_1)$ is dequeued and (n_3, n_6) is added to S. Then, when $(n_6, 6, q_1)$ is dequeued and edge (n_3, n_6) is checked, note that the condition of lines 20-22 is met; we can compute an upper distance bound for all points on (n_3, n_6) (since n_6 has been reached from all query points). This gives us the first ANN p_3 with $d_{sum}(p_3,Q) \le 14$. Note that 14 is just an upper bound for $d_{sum}(p_3,Q)$ since it is possible to visit p_3 via another path (i.e., via node n_3) and find a smaller value. Now, $best_dist$ is updated to 14 and (n_3, n_6) is removed from S since, from the information so far, $d(n_6, q_1) = 4$, $d(n_6, q_1) = 6$, $d(n_3, q_1) \ge 6$, and $d(n_3, q_2) \ge 6$, $d_{sum}(p_3,Q)$ cannot be improved. When (n_3,n_6) is later visited (at dequeuing $(n_3, 7, q_2)$), it is added to S for the same reason. CE continues this way and, when $(n_7, 8, q_1)$

is popped, the actual ANN p_1 , with $d_{sum}(p_1,Q)=10$ is found. Then, (n_2,n_7) is removed from S and, eventually, CE terminates when S becomes empty.

The points of an edge are examined at most |Q| times and a node can be enqueued at most |Q| times. In addition, CE does not use Euclidean distance bounds; thus, it can be applied in the general case, where there are no relationships between edge weights and Euclidean distances between the corresponding nodes. Nevertheless, CE can be adapted to use Euclidean bounds in the computation of lb(B.node) (see line 26) by considering the $\max\{d^{\mathcal{E}}(B.node,q_i),B.dist\}$ for each q_i where from B.node has not been seen.

5 Variants of ANN Queries

An interesting variant of the ANN query takes as input a set of query points Q and finds the location l on the network that minimizes the aggregate function without requiring *l* to be an object. For instance, suppose that the mobile users want to meet at the best location in the graph, without caring whether there is a particular facility there. We call such queries aggregate center (AC) queries. Euclidean AC queries can be solved efficiently using numerical methods. However, in a spatial network, it is not trivial to find the center of a group of query points. Aggregate center queries can be directly processed by the proposed algorithms. All edges are treated as populated. In addition, there are no accesses to any points, but the virtual points on the edges that minimize the aggregate function are computed as discussed in Section 3.2. IER, in this case, employs an R-tree that indexes the edges of the network.

Concerning ANN queries, the d_{sum} and d_{max} functions have some interesting weighted variants. Assume, for instance, that every q_i is the position of some vehicle carrying w_i passengers and the goal is to find the facility pthat minimizes the total distance traveled by all passengers (as opposed to vehicles), i.e., $sum\{w_id(q_i, p), \forall q_i \in Q\}$. Similarly, if each vehicle has an average travel speed v_i , then the facility p that leads to the earliest meeting time is the one that minimizes $max\{d(q_i, p)/v_i, \forall q_i \in Q\}$, i.e., $w_i = 1/v_i$. Our algorithms can be easily adapted for weighted queries. For IER, we can show that the weighted Euclidean component distance lower bounds the corresponding weighted network component distance. In addition, the Euclidean ANN algorithm used by IER is tuned to return incrementally weighted ANN. Finally, in TA and CE, the network nodes are visited in order of their weighted distance from any query point and the termination conditions and lower bounds are adjusted accordingly.

Finally, our algorithms can be used for complex ANN queries, carrying *selection constraints* or *preferences* on attributes of the interesting points other than their locations. For instance, consider three users who want to meet at the nearest restaurant which serves Mexican food. In this case, the interesting points (e.g., restaurants) carry some nonlocation information (e.g., the food they serve). During the search, our algorithms can filter out from consideration those points that do not qualify the selection conditions (e.g., restaurants that do not serve Mexican food). As an example of another ANN query that carries nonlocation preferences, consider three users who want to meet at the nearest and

^{2.} Note that these aggregate distances are just upper bounds since edge (n_x,n_z) can be later visited again (via another path) and the distances of points on it can be improved.

TABLE 1
Real Data Sets Used in the Experiments

Id	Description	# nodes	# edges
NA	road segments in North America	175,813	179,179
CN	rail-roads of China	32,925	33,120
SF	San Francisco road map	174,956	223,001
TG	San Joaquin County road map	18,263	23,874
OL	Oldenburg road map	6,105	7,035

cheapest restaurant. In this case, the aggregate function also contains nonlocation components (e.g., restaurant price) for the interesting points. For such queries, incremental versions of our ANN algorithms could be used in combination with incremental ranking algorithms for the nonlocation components to retrieve the combined top-k results (e.g., using the rank-join operators of [6], [10]).

6 EXPERIMENTAL EVALUATION

In this section, we evaluate the efficiency of the proposed IER, TA, and CE algorithms. We developed three SPQ variants that use none, partial, or full materialization of network distances. The first is the A* algorithm. For the second SPQ variant, we implemented a 2-level HiTi graph for each network as suggested in [9]. The number of subgraphs in HiTi was tuned to 10^2 after comparing versions of 5^2 , 10^2 , 15^2 , and 20^2 subgraphs. For the third SPQ algorithm, we constructed a secondary memory array that materializes all $O(|V|^2)$ distances. Each access to a materialized network distance costs a disk page access. The algorithms were developed in C++ and the experiments were executed on a PC with a Pentium 4 CPU of 2.3GHz. We used an LRU memory buffer of 1Mb and the page size was set to 4Kb.

6.1 Experimental Setup

Table 1 contains the real road networks of the evaluation. NA and CN were downloaded from www.maproom.psu. edu/dcw/. SF, TG, and OL were obtained from [1]. Since the original networks were not connected, we extracted the largest connected components from them. The coordinates of the nodes are normalized in the domain $[0,10,000]^2$. The weight of each edge was set to the Euclidean distance between the end-points multiplied by a random number chosen from the range [1,F]. In this way, the Euclidean lower bound of Lemma 1 holds, whereas, F reflects the factor by which the actual weight may deviate from the Euclidean distance.

We uniformly generated points on the network edges. In order to control the density of the generated points, we set the distance between adjacent points to a parameter G. On the CN network, in specific, we used a real point data set, which is a hypsography supplemental point data set (51,663 points) obtained from the same source. The points in the query set Q are generated randomly on edges of a random connected subnetwork covering A percent of the network edges.

TABLE 2 Comparisons of Different Algorithms

Method	I/O	time (sec)	network node accesses				
d_{sum}							
CE	1286	12.06	35995				
TA-A*	569	1.38	5000				
IER-A*	530	1.66	6343				
IER-HiTi	543	189.51	1.1e6				
IER-Full	70320	140.64	4395				
d_{max}							
CE	707	2.22	8380				
TA-A*	736	2.68	9568				
IER-A*	515	1.41	5575				
IER-HiTi	479	44.25	2.9e5				
IER-Full	35808	71.62	2238				
ANN center queries							
IER-A*, d_{sum}	510	1.65	6338				
IER-A*, d_{max}	507	1.38	5557				

Unless otherwise stated, each query has |Q|=8 query points randomly generated in A=4 percent of the network and the number of aggregate nearest neighbors k is set to 10. The default values for the other parameters are F=1 and $G=0.1\overline{W}$, where \overline{W} is the average edge weight. For each experimental setting, we averaged the results of the algorithms over 10 queries in order to reduce the randomness effect.

6.2 Performance Study

Table 2 shows the performance of the algorithms on the SF network using the default data and query generation parameters. Each row corresponds to an ANN algorithm, the SPQ variant used by it, and the aggregate distance function (d_{sum} or d_{max}). We show the results of SPQ implementations that use partial and full materialization for IER. Materialization is expected to produce similar results for TA, whereas it is inapplicable for CE. Note that the full materialization approach is too slow in terms of I/O and response time since each network distance computation incurs a random access. Although the HiTi implementation incurs few page accesses, its execution cost is high because HiTi search cannot be used incrementally, as opposed to A^* . The reason is that HiTi computes each time the shortest path distance without going through the intermediate nodes. Thus, any distance for these nodes (if required later) has to be computed from scratch at a nonnegligible computational cost. On the other hand, the optimized version of A*, discussed in Section 4.1, caches the distances of intermediate nodes in path computations and uses the heap of the previous search incrementally to compute the next shortest path(s) efficiently. Since the full materialized approach and the HiTi search have high execution cost, we omit them from the remainder of the evaluation and consider A* as a standard implementation for SPQs.

Observe that CE performs better for d_{max} than for d_{sum} . This is attributed to the fact that the lower bound used for pruning edges is much tighter for d_{max} compared to d_{sum} . For d_{max} , in order for a visited edge to be inserted or maintained in S, it should be closer than $best_dist$ from all query points. On the other hand, TA performs better for d_{sum} than for d_{max} because the termination condition holds

^{3.} Network distances from the same source node can span across an average of $\frac12|V|/1,\!024$ pages (assuming that a float takes 4 bytes).

TABLE 3
Page Accesses on Different Networks

Method	CE,sum	TA,sum	IER,sum	CE,max	TA,max	IER,max
NA	421	210	367	262	290	283
SF	1286	569	530	707	736	515
TG	213	115	99	139	153	119
OL	64	28	41	34	43	34
CN	135	67	130	114	114	147

earlier for d_{sum} than for d_{max} . IER is fast and has fewer page accesses than the other methods. Also, its performance is stable over different aggregate functions. The last two rows of Table 2 show the performance of IER for aggregate center queries (described in Section 5). Note that AC queries have similar performance to ANN queries in this setting since most edges are populated.

Table 3 shows the effect of different networks on the number of page accesses by the algorithms. The cost of IER is linear to the size of the network (i.e., the number of edges). On the other hand, the costs of TA and CE increase superlinearly with the network density. For instance, CE's cost on SF is nearly triple compared to its cost on NA, even though the two networks have similar number of nodes. Since TA and CE traverse the network around the query points exhaustively, in dense networks, the same edges and nodes are visited from multiple paths, greatly increasing the complexity. On the other hand, IER is based mainly on shortest path computations, which are not very sensitive to

the network density. As in the previous experiment, CE performs better for d_{max} than d_{sum} , TA performs better for d_{sum} than d_{max} , and IER has stable and best overall performance for different aggregate functions.

In the next experiment, we compare the three algorithms on the SF network as a function of A, i.e., the subnetwork area where the query points lie. Fig. 10 shows the performance in terms of page accesses and response time. The I/O cost is decomposed to accesses on the network adjacency list file, on the point B + -tree, and on the R-tree. As expected, the cost increases with A since the query points span a wider range of the network. For d_{sum} queries, TA and IER have similar performance with IER being marginally better in most cases. On the other hand, CE has consistently worse performance than the other methods. For d_{max} queries, IER outperforms CE and TA, but the difference is not large. CE is marginally faster than TA in this case. The execution times, in general, agree with the I/ O figures, with the exception of CE for d_{sum} queries, which is much slower than the other methods due to the large part of the network it has to explore from all query points. The difference is not as high in terms of I/O due to buffering effects.

Fig. 11 shows the effect of the number |Q| of query points on the performance of the algorithms. Observe that the number of page accesses converges as |Q| increases because the query points are distributed in the same query area. Similar to the previous experiments, CE does not perform well for d_{sum} queries, whereas it outperforms TA for d_{max}

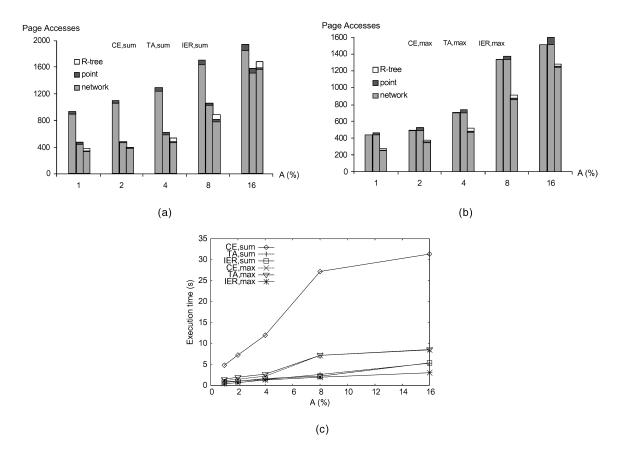


Fig 10. Cost as a function of query area A. (a) Page accesses for d_{sum} . (b) Page accesses for d_{max} . (c) Execution time.

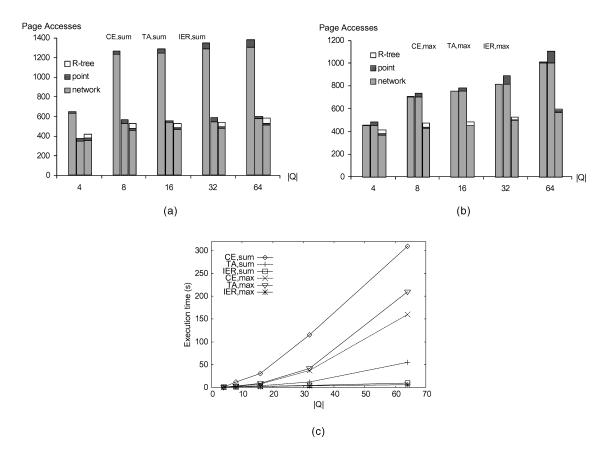


Fig. 11. Cost as a function of the number of query points |Q|. (a) Page accesses for d_{sum} . (b) Page accesses for d_{max} . (c) Execution time.

queries. The cost of CE increases fast with |Q|, for d_{sum} queries, because the same edges and their point groups are checked multiple times (at most |Q|) and the cost of each check is directly proportional to |Q|. For d_{max} queries, the effect is smoother due to the stricter pruning condition. TA's execution cost is also high due to the larger number of SPQ queries it has to perform. On the other hand, the cost of IER is affected less by |Q| because, with the help of the tree, it can discover fast a good $best_dist$ which prunes the search space effectively.

In Fig. 12, we compare the algorithms by varying the number k of ANN to be retrieved. Observe that the number of network and R-tree I/Os is insensitive to this parameter. On the other hand, the accesses on the point file increase linearly with k. Fig. 12c shows the effect on the execution time. Since the dominating cost is the network access, the performance scales well with k and the execution time increases slowly as k increases.

The next comparison factor is the density G/\overline{W} of the data points on the network (Fig. 13). Note that the density of the points is high when G/\overline{W} is small and vice versa. As G/\overline{W} increases, the number of network pages accessed increases slowly since more edges become empty. On the other hand, the accesses to the point file and the R-tree (by IER) decrease since P becomes smaller. In general, the performance of all algorithms is insensitive to this parameter.

In the next experiment, we test the effect of points distribution in the network. We generated four clusters of 100K points each according to the methodology of [19]. For

each cluster, a random point is generated at its first point. Then, the network is traversed from this point. Whenever an edge is met for the first time, points are generated on it. The approximate distance between two consecutive generated points is initially G and increases as the network is expanded to reach $G \times spread$ for the final point. Large values of spread generate more uniform distributions, whereas small values generate more skewed data. Fig. 14 shows the performance of the algorithms as a function of the spread parameter. As expected, for skewed distributions, the algorithms are slower since they have to explore larger parts of the network until they find the solutions.

We also compared the algorithms for *weighted* ANN queries, described in Section 5. Fig. 15 shows the performance of the algorithms as a function of the skew in the distribution of weights to query points. Note that only the performance of CE for d_{sum} queries is affected by the skew on the weights. The more skewed the weights are, the larger part of the network CE has to explore from a single source. All visited populated edges are then added on S, which cannot be removed until visited by all other points.

So far, IER dominates over TA and CE in almost all tested cases. Nonetheless, IER is not the best method when the weights of the edges are not proportional to their lengths as the next experiment suggests. We compared the algorithms after distorting the edge weights by different factors F (Fig. 16). Observe that TA and CE are not affected by this parameter. On the other hand, the performance of IER degrades with F, especially for d_{max} queries, since the algorithm is based on the effectiveness of Euclidean

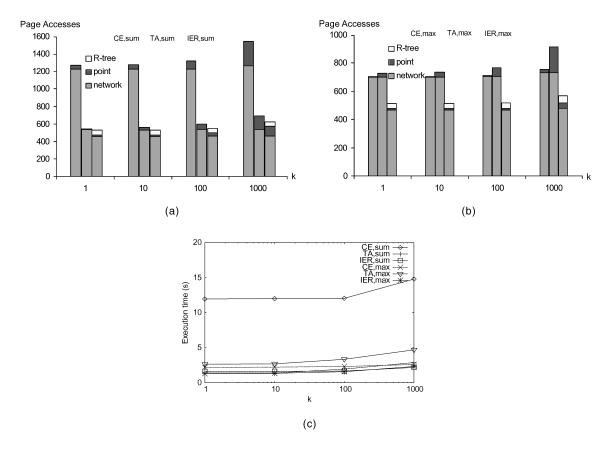


Fig. 12. Cost as a function of k. (a) Page accesses for d_{sum} . (b) Page accesses for d_{max} . (c) Execution time.

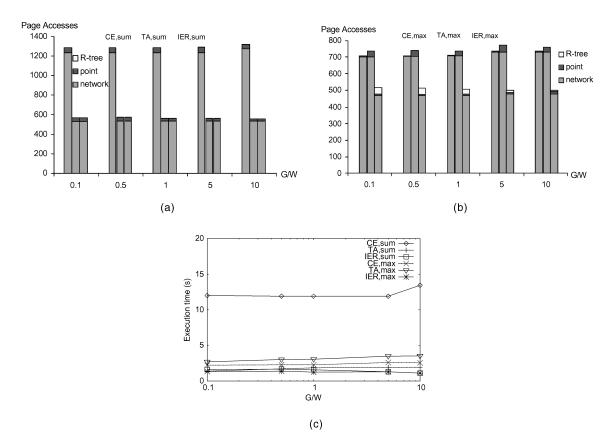


Fig. 13. Cost as a function of the ratio G/\overline{W} . (a) Page accesses for d_{sum} . (b) Page accesses for d_{max} . (c) Execution time.

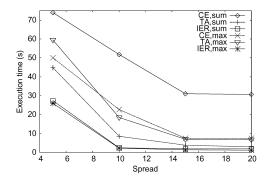


Fig. 14. Effect of points skew.

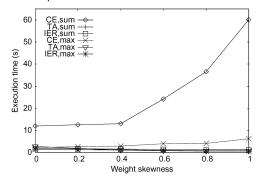


Fig. 15. Weighted ANN.

distance as a lower bound of the network distance. As the edge weights become less proportional to the Euclidean distance, the Euclidean ANN distances become looser as a bound and IER explores a large number of edges and points before the result is guaranteed to be found. Thus, for large values of F, TA becomes the best method for d_{sum} queries and CE dominates for d_{max} queries.

7 CONCLUSION

In this paper, we have studied the interesting problem of aggregate nearest neighbor queries in road networks. Processing ANN queries in road networks cannot be achieved by straightforward applications of previous approaches for the Euclidean space [11] due to the complexity of shortest path computations as opposed to geometric distances. We presented three algorithms that consider this inherent difficulty of the problem. IER incrementally retrieves Euclidean aggregate nearest neighbors and computes their network distances by shortest path queries until the result cannot be improved. TA and CE explore the network around the query points until the aggregate nearest neighbors are discovered. Our techniques can be applied for various aggregate distance functions (sum and max). In addition, they can be combined with spatial access methods and shortest path materialization techniques. A thorough experimental study suggests that their relative performance depends on the problem characteristics. IER is the best algorithm when the edge weights

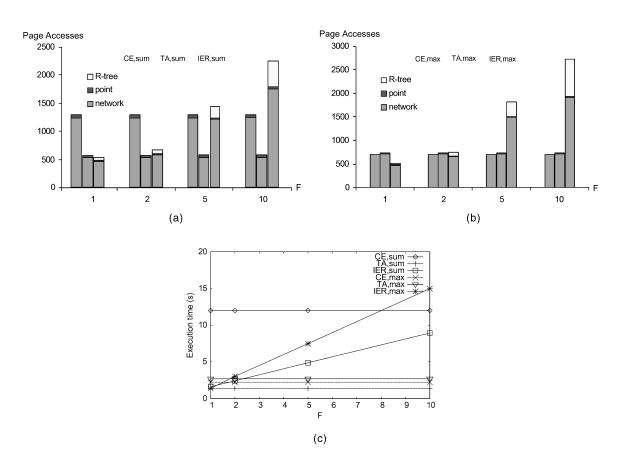


Fig. 16. Effect of F. (a) Page accesses for d_{sum} . (b) Page accesses for d_{max} . (c) Execution time.

are proportional to their lengths since, in that case, Euclidean distance becomes a quite tight lower bound of the actual network distance. Nevertheless, the performance of IER degrades fast as the weights are less reflected by the edge lengths. For such cases, TA is the most appropriate method for sum queries, whereas CE is the best approach for max queries. In addition, TA and CE are the only choices when the interesting points are not indexed by R-trees or when the Euclidean distance bounds may not be used (e.g., in nonspatial networks). In the future, we plan to study the applicability of our techniques for problems where the set of query points is very large (i.e., it does not fit in memory), considering appropriate memory management techniques.

ACKNOWLEDGMENTS

This work was supported by grants HKU 7149/03E and HKUST 6178/04E from Hong Kong RGC.

REFERENCES

- [1] T. Brinkhoff, "A Framework for Generating Network-Based Moving Objects," *GeoInformatica*, vol. 6, no. 2, pp. 153-180, 2002. E.W. Dijkstra, "A Note on Two Problems in Connection with
- Graphs," Numerische Mathematik, vol. 1, pp. 269-271, 1959.
 R. Fagin, A. Lotem, and M. Naor, "Optimal Aggregation Algorithms for Middleware," Proc. Symp. Principles of Database Systems, 2001.
- [4] G.R. Hjaltason and H. Samet, "Distance Browsing in Spatial Databases," ACM Trans. Database Systems, vol. 24, no. 2, pp. 265-
- Y.-W. Huang, N. Jing, and E.A. Rundensteiner, "Integrated Query Processing Strategies for Spatial Path Queries," Proc. Int'l Conf. Data Eng., 1997.
- I.F. Ilyas, W. Aref, and A. Elmagarmid, "Supporting Top-k Join Queries in Relational Databases," Proc. Int'l Conf. Very Large Data
- C.S. Jensen, J. Kolar, T.B. Pedersen, and I. Timko, "Nearest Neighbor Queries in Road Networks," *Proc. ACM Int'l Workshop* Geographic Information Systems, 2003.
- N. Jing, Y.W. Huang, and E.A. Rundensteiner, "Hierarchical Encoded Path Views for Path Query Processing: An Optimal Model and Its Performance Evaluation," IEEE Trans. Knowledge and Data Eng., vol. 10, no. 3, pp. 409-432, 1998.
- S. Jung and S. Pramanik, "An Efficient Path Computation Model for Hierarchically Structured Topographical Road Maps," IEEE Trans. Knowledge and Data Eng., vol. 14, no. 5, pp. 1029-1046, 2002.
- [10] A. Natsev, Y.-C. Chang, J.R. Smith, C.-S. Li, and J.S. Vitter, "Supporting Incremental Join Queries on Ranked Inputs," Proc. Int'l Conf. Very Large Data Bases, 2001.
- [11] D. Papadias, Q. Shen, Y. Tao, and K. Mouratidis, "Group Nearest Neighbor Queries," Proc. Int'l Conf. Data Eng., 2004.
- [12] D. Papadias, J. Zhang, N. Mamoulis, and Y. Tao, "Query Processing in Spatial Network Databases," *Proc. Int'l Conf. Very* Large Data Bases, 2003.
- [13] T. Seidl and H.-P. Kriegel, "Optimal Multi-Step k-Nearest
- Neighbor Search," ACM SIGMOD, 1998.
 [14] C. Shahabi, M.R. Kolahdouzan, and M. Sharifzadeh, "A Road Network Embedding Technique for k-Nearest Neighbor Search in Moving Object Databases," Proc. ACM Int'l Workshop Geographic Information Systems, 2002.
- [15] S. Shekhar, A. Kohli, and M. Coyle, "Path Computation Algorithms for Advanced Traveller Information System (ATIS)," Proc. Int'l Conf. Data Eng., 1993.
- [16] S. Shekhar and D. Liu, "CCAM: A Connectivity-Clustered Access Method for Networks and Network Computations," IEEE Trans. Knowledge and Data Eng., vol. 19, no. 1, pp. 102-119, 1997.
- [17] S. Shekhar and J.S. Yoo, "Processing In-Route Nearest Neighbor Queries: A Comparison of Alternative Approaches," Proc. ACM Int'l Workshop Geographic Information Systems, 2003.

- [18] S.H. Woo and S.B. Yang, "An Improved Network Clustering Method for I/O-Efficient Query Processing," Proc. ACM Int'l Workshop Geographic Information Systems, 2000.
- [19] M.L. Yiu and N. Mamoulis, "Clustering Objects on a Spatial Network," Proc. ACM SIGMOD Conf., 2004.



Man Lung Yiu received the bachelors degree in computer engineering from the University of Hong Kong, China, in 2002. He is currently a PhD candidate in the Department of Computer Science at the University of Hong Kong. His research interests include databases and data mining.



Nikos Mamoulis received a diploma in computer engineering and informatics in 1995 from the University of Patras, Greece, and the PhD degree in computer science in 2000 from the Hong Kong University of Science and Technology. Since September 2001, he has been an assistant professor at the Department of Computer Science, University of Hong Kong. In the past, he has worked as a research and development engineer at the Computer Technology

Institute, Patras, Greece, and as a postdoctoral researcher at the Centrum voor Wiskunde en Informatica (CWI), the Netherlands. His research interests include spatial, spatio-temporal, multimedia, objectoriented, and semistructured databases, and constraint satisfaction problems.



Dimitris Papadias is an associate professor at the Computer Science Department, Hong Kong University of Science and Technology. Before joining HKUST in 1997, he worked and studied at the German National Research Center for Information Technology (GMD), the National Center for Geographic Information and Analysis (NCGIA, Maine), the University of California at San Diego, the Technical University of Vienna, the National Technical University of Athens,

Queen's University (Canada), and the University of Patras (Greece). He has published extensively and been involved in the program committees of all major database conferences, including SIGMOD, VLDB, and ICDE.

> For more information on this or any other computing topic, please visit our Digital Library at www.computer.org/publications/dlib.