EAR-Oracle: On Efficient Indexing for Distance Queries between Arbitrary Points on Terrain Surface

BO HUANG*, Southern University of Science and Technology, China VICTOR JUNQIU WEI[†], The Hong Kong Polytechnic University, China RAYMOND CHI-WING WONG, The Hong Kong University of Science and Technology, China BO TANG[†], Southern University of Science and Technology, China

Due to the advancement of geo-positioning technology, the terrain data has become increasingly popular and has drawn a lot of research effort from both academia and industry. The distance computation on the terrain surface is a fundamental and important problem that is widely applied in geographical information systems and 3D modeling. As could be observed from the existing studies, online computation of the distance on the terrain surface is very expensive. All existing index-based methods are only efficient under the case where the distance query must be performed among a small set of predefined points-of-interest known apriori. But, in general cases, they could not scale up to sizable datasets due to their intolerable oracle building time and space consumption.

In this paper, we studied the arbitrary point-to-arbitrary point distance query on the terrain surface in which no assumption is imposed on the query points, and the distance query could be performed between any two arbitrary points. We propose an indexing structure, namely Efficient Arbitrary Point-to-Arbitrary Point Distance Oracle (EAR-Oracle), with theoretical guarantee on the accuracy, oracle building time, oracle size and query time. Our experiments demonstrate that our oracle enjoys excellent scalability and it scales up to enormous terrain surfaces but none of the existing index-based methods could be able to. Besides, it significantly outperforms all existing online computation methods by orders of magnitude in terms of the query time.

CCS Concepts: • **Information systems** → **Proximity search**.

Additional Key Words and Phrases: distance query, spatial data management, storage, indexing, physical database design

ACM Reference Format:

Bo Huang, Victor Junqiu Wei, Raymond Chi-Wing Wong, and Bo Tang. 2023. EAR-Oracle: On Efficient Indexing for Distance Queries between Arbitrary Points on Terrain Surface. *Proc. ACM Manag. Data* 1, 1, Article 14 (May 2023), 26 pages. https://doi.org/10.1145/3588694

Authors' addresses: Bo Huang, huangb2019@mail.sustech.edu.cn, Department of Computer Science and Engineering, Southern University of Science and Technology, Shenzhen, China; Victor Junqiu Wei, wjqjsnj@gmail.com, Department of Computing, The Hong Kong Polytechnic University, Hong Kong, China; Raymond Chi-Wing Wong, raywong@cse.ust.hk, Department of Computer Science and Engineering, The Hong Kong University of Science and Technology, Hong Kong, China; Bo Tang, tangb3@sustech.edu.cn, Research Institute of Trustworthy Autonomous Systems, Department of Computer Science and Engineering, Southern University of Science and Technology, Shenzhen, China.

Permission to make digital or hard copies of all or part of this work for personal or classroom use is granted without fee provided that copies are not made or distributed for profit or commercial advantage and that copies bear this notice and the full citation on the first page. Copyrights for components of this work owned by others than the author(s) must be honored. Abstracting with credit is permitted. To copy otherwise, or republish, to post on servers or to redistribute to lists, requires prior specific permission and/or a fee. Request permissions from permissions@acm.org.

© 2023 Copyright held by the owner/author(s). Publication rights licensed to ACM. 2836-6573/2023/5-ART14 \$15.00 https://doi.org/10.1145/3588694

^{*}Part of the work was done when Bo Huang was a research assistant at the Hong Kong Polytechnic University.
†Corresponding authors of this research.

1 Introduction

With the development of geo-positioning technology, terrain data has become popular and query processing on terrain surface becomes an emerging research topic in both academia and industry [11, 13, 22, 23, 29, 34, 41, 42, 44, 45]. As Figure 1 shows, a terrain surface is a planar graph consisting of faces, edges and vertices. Each face on a terrain surface is a triangle with three adjacent vertices and three adjacent edges. Each edge connects two adjacent vertices and each vertex is a 3D point. As the figure shows, the terrain in this example contains 18 vertices (represented by solid dots), 39 edges and 23 faces (i.e., triangles).

The shortest distance between two points on the terrain surface is called *geodesic shortest distance*. It is defined to be the length of the shortest path between the two points on the terrain surface, namely *geodesic shortest path*. Consider the example in this figure. There are two arbitrary points on the terrain surface, namely s and t, defined by two hollow dots. The dashed line GP which consists of many line segments denotes the geodesic path between s and t. The length of the path is their geodesic distance. The dashed line EP corresponds to their shortest path in the Euclidean space and the length of this path is their Euclidean distance. It is worth mentioning that the geodesic distance is significantly different from the traditional Euclidean distance. According to the existing studies [11], the difference between the geodesic distance and the Euclidean distance could be as large as 300%.

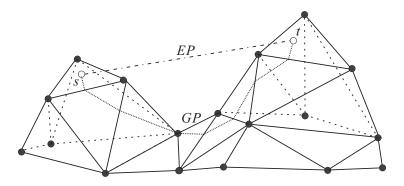


Fig. 1. An Example of Terrain Surface

The distance query on terrain surfaces has many applications. (1) With the rise of Metaverse [27, 28], 3D modeling of buildings and infrastructures in the urban area and the objects such as mountains, hills and valleys in the rural areas become more and more popular. The shortest geodesic distance computation [27, 28] is a fundamental building block for location-based services such as the POI recommendation in its own virtual world. (2) In Geographical Information System (GIS), the geodesic distances are used to compute the travel cost (e.g., travel time and energy consumption) from one place to another [33]. Besides, life scientists study the travel patterns of animals by using the geodesic distances between their residential sites [14, 30]. (3) In the scientific 3D modeling [1, 20, 25, 35], each 3D object such as an organ has many reference points and the geodesic distances between the reference points are used as their key features for scientific analysis. (4) In spatial data-mining, many techniques frequently invoke geodesic distance queries. One typical example is clustering where the inner-cluster geodesic distances and inter-cluster geodesic distances are used frequently [7, 40]. In spatial co-location pattern mining, the geodesic distance queries are also largely invoked for checking co-location patterns [18, 32].

Although there are a lot of existing studies on distance queries on terrain surfaces [2, 4, 8, 15, 22, 23, 26, 29, 31, 41–43], they are not efficient enough for distance query processing between two arbitrary points. The first category of the existing studies consists of the on-thefly algorithms [8, 31, 43]. The time complexity of each exact on-the-fly algorithm is larger than $O(N^2)$, where N is the number of vertices on the terrain surface. This complexity is not tolerable for sizable datasets and could not scale up. Each of the existing approximate algorithms [22, 23] takes $O((N+N')\log(N+N'))$ time, where N' is the number of additional points added for the distance computation. The time complexity is still too large to apply for many real-world applications. According to the experiment of [41, 42], the running time of the algorithm is more than 300 seconds for a small dataset with only 300K vertices which is very slow and prevents its usage in many real-time applications. The second category of the existing studies contains the *index-based methods* [4, 41, 42] which accelerate the query processing with a pre-computed indexing structure. To the best of our knowledge, there is no index-based method for computing the exact distances and thus, all algorithms in this category are approximate algorithms. The state-of-the-art algorithm in this category [42] focuses on the POI-to-POI query where the query must be performed among a small set of points-of-interests known apriori. Besides, the set of POIs is assumed to be typically significantly smaller than the number of vertices on the terrain surface. In the general cases where there is no assumption on the locations of the query points and the query could be performed between two arbitrary points, all existing index-based algorithms [4, 41, 42] introduce a large number of auxiliary points, namely Steiner points, whose amount is typically orders of magnitude larger than the number of vertices on the terrain surface. Their indexing structures are built upon these Steiner points in place of the original POIs or vertices. Since the number of Steiner points introduced is orders of magnitude larger than that of original vertices on the terrain surface, the existing index-based algorithms inevitably have a prohibitively large building time and space consumption which renders them unscalable to sizable terrain datasets. According to our experiments, their building time is more than 3 hours and their memory usage exceeds our memory budget (i.e., 256GB) even for a small terrain with 10,243 vertices only.

Table 1. Comparison of Our Algorithm and Existing Algorithms

Algorithm	Building Time	Space Consumption	Query Time	Error Bound	Support Weighted Terrain?	
Fixed Scheme [26]	-	-	Large	Small	Yes	
Unfixed Scheme [4]	-	-	Large	Small	Yes	
K-Algo [22]	-	-	Large	Small	No	
SP-Oracle [15]	Large	Large	Small	Small	Yes	
SE-Oracle [42]	Large	Large	Small	Small	No	
EAR-Oracle (Proposed)	Small	Small	Small	Small	Yes	

Motivated by this, in this paper, we propose an indexing structure, namely Efficient Arbitrary Point-to-Arbitrary Point Distance Oracle (EAR-Oracle), for the arbitrary point-to-arbitrary point distance query processing on the terrain surface. Note that our problem is more general than the traditional POI-to-POI query, where each query point must be pre-defined. EAR-Oracle integrates the online search and our proposed novel indexing structure called highway network. The highway network is a sparse graph which indexes the pairwise distances between the highway nodes (which are carefully selected "hub" points on the terrain surface) and bridges the distant regions. It is worth mentioning that it is non-trivial to design a lightweight highway network which provides accurate distances since it is challenging to select the highway nodes and build the highway edges effectively. With the

help of this network, the distance query between two points in a local area could be answered by a local online search and the distance between two points in the distant areas is processed by using the highway network. Our theoretical analysis and empirical study demonstrate that the highway network-based approach is *lightweight* (which incurs very small indexing overhead and query cost). As such, it could scale up and it also provides highly accurate results. Our contributions are three-folds. Firstly, we propose a novel highway network-based approach for the arbitrary point-to-arbitrary point distance query on terrain surfaces. To the best of our knowledge, it is the first index-based algorithm which could answer this kind of query efficiently with accuracy guarantee. Secondly, we provide thorough theoretical analysis on the complexities of its building time, space consumption, query time and also the error bound. Thirdly, we conducted extensive empirical study and our experimental results show that our algorithm outperforms the existing algorithms significantly by orders of magnitude in terms of building time, space consumption and query time.

The remainder of the paper is organized as follows. Section 2 presents the problem definition. Section 3 reviews the related studies and compares them with this paper. Section 4 demonstrates our proposed indexing structure, *Efficient Arbitrary Point-to-Arbitrary Point Oracle*. Section 5 reports the experimental results. Finally, Section 6 concludes this paper.

2 Problem Definition

Consider a terrain surface T. Let V denote the set consisting of all vertices of T and let E denote the set of all edges of T. The size of the terrain, denoted by N, is defined to be the cardinality of V (i.e., N = |V|). Consider a vertex v in V. We denote the three coordinate values of v as x_v , y_v and z_v , respectively. Let F denote the set of all faces of T. Each face f in F is associated with a weight, denoted by w(f), which is a positive real number. The weights capture the different travel costs (e.g., time and energy consumption) for a distance unit on different faces (e.g., it takes more time to travel through a sandy area or wetland than a normal ground even though the travel distances are the same) and all terrain properties regarding the travel cost such as slopes, terrain types (e.g., wetland, sand and rock) and obstacles could be encoded as weights [3, 15, 26]. It is worth mentioning that in the general case where the weight of each face could be any positive real number, we call such a terrain surface a weighted terrain surface and in the case where the weight of each face is equal to 1, the terrain surface degenerates to an unweighted terrain surface.

Consider two arbitrary surface points s,t and let $\pi_g(s,t)$ denote a path between them on the terrain surface. Formally, $\pi_g(s,t)$ consists of a sequence X of line segments and each segment lies on a unique face of the terrain surface. Given a line segment $x \in X$, we denote the unique face that x lies on by f_x and we denote the length of x by l(x). The length of $\pi_g(s,t)$, denoted by $l(\pi_g(s,t))$, is defined to be $\sum_{x\in X}(w(f_x)\cdot l(x))$ which is the sum over the product of the length of each line segment in X and the weight of the face it lies on. The geodesic shortest path between s and t, denoted by $\Pi_g(s,t)$, is defined to be the path between s and t on the terrain surface with the smallest length (i.e., $\Pi_g(s,t) = \arg\min_{\pi_g(s,t)}\{l(\pi_g(s,t))\}$). The geodesic distance between s and t, denoted by $d_g(s,t)$, is defined to be the length of $\Pi_g(s,t)$. Note that $d_g(\cdot,\cdot)$ is a metric and the triangle inequality could be applied.

Problem 1 (Distance Oracle). We would like to design an indexing structure, namely distance oracle, for the distance query processing on terrain surfaces which provides approximate distance and has a small building time, a small space consumption, a small query time and an accuracy guarantee.

To the best of our knowledge, there is no existing work which could answer the distance queries between arbitrary points efficiently with accuracy guarantee on the terrain surface.

3 Related Work

In this section, we review the existing studies about the query processing on the terrain surface including the distance queries, k nearest neighbor queries, reverse k nearest neighbor queries, etc. Since this paper focuses on the distance query, Section 3.1 and Section 3.2 present the existing studies on the distance query, where Section 3.1 surveys *on-the-fly algorithms* (which compute the distance online without any preprocessing) and Section 3.2 summarizes the existing work on *index-based algorithms* (which accelerate the distance query processing with a pre-computed indexing structure). Section 3.3 introduces some other related studies. Section 3.4 finally compares the existing studies with this paper.

3.1 On-the-fly Algorithms

There are three existing on-the-fly algorithms of finding the exact geodesic shortest distance between two arbitrary points on terrain surfaces [8, 31, 43]. Their time complexities are $O(N^2 \log N)$, $O(N^2)$ and $O(N^2 \log N)$, respectively, which are prohibitively large and prevent their usage in many real-world applications.

Motivated by this, a lot of research effort was put into the development of the approximate distance computation which could have a smaller time complexity [22, 23, 26]. The major idea of all existing approximate algorithms is introducing many additional auxiliary points, called Steiner points, into the terrain surface and then connecting auxiliary points with many auxiliary edges. Finally, they obtain a graph by introducing the auxiliary points and edges. They find the approximate geodesic distance through the distance computation in the graph. The running time is $O((N+N')\log(N+N'))$, where N' is the number of auxiliary points introduced. Their differences lie on their methods of the auxiliary points selection and auxiliary edges construction. The first attempt in this category, namely Fixed Scheme [26], is to introduce m auxiliary points uniformly in each edge of the terrain surface and establish an auxiliary edge between each pair of auxiliary points on the same face. However, its error bound has a terrain-related term. Although its empirical error is fairly small when a proper value of *m* is provided, it still takes a quite long time for distance query processing. The second one, namely K-Algo [22], adopts a similar method but has a different strategy of introducing auxiliary points on each edge. As such, it provides ϵ -approximate distance, where ϵ is a user-defined error parameter. The error is achieved through placing auxiliary points by a terrain-related geometry property. However, this property may place a large amount of auxiliary points and thus, more time is required for query processing in K-Algo. In addition, K-Algo could only be applied to unweighted terrain surfaces and does not support weighted terrain surfaces. The third one, namely *Unfixed Scheme* [4], introduces auxiliary points in each bisection of each face by using a geometry-based scheme and introduces an auxiliary edge between each pair of auxiliary points in the same vicinity. The same as the second one, it also provides ϵ -approximate distance. However, for the faces with sharp angles, the *Unfixed Scheme* will also place quantities of auxiliary points which causes slow query response. Compared with the exact methods, the approximate ones have a highly boosted running time but the running time is still too large to be used in real-time applications.

3.2 Index-Based Algorithms

To further boost the distance query processing, the index-based methods were proposed [4, 21, 42]. [21] proposed a *Single-Source All-Destination* (SSAD in short) indexing structure, which indexes all distances between a fixed source point and any other point on the terrain

surface. It has a $O(N^2 \log N)$ building time, O(N) space consumption and a O(1) query time. But, it is limited to a fixed source point which must be given before the building of the index and could not be changed in the query phase. Then, [15] proposed an indexing structure, namely Steiner Point-Based Oracle (SP-Oracle in short), which is an index-based version of *Unfixed Scheme*. Note that, in this paper, the additional auxiliary points added are also called Steiner points and the graph obtained from the auxiliary points and edges is called Steiner graph. SP-Oracle builds an indexing structure for the exact distance query processing on the Steiner graph. It provides ϵ -approximate distance and the complexities of its building time, space consumption and query time are $O(\frac{N\log\frac{1}{\epsilon}}{sin^2(\theta)\epsilon^{2.5}}\log^3(\frac{N\log\frac{1}{\epsilon}}{sin(\theta)\epsilon^{1.5}})\log^2\frac{1}{\epsilon})$, $O(\frac{N}{\sin(\theta)\epsilon^{1.5}}\log^2(\frac{N}{\epsilon})\log^2\frac{1}{\epsilon})$ and $O(\frac{1}{\sin(\theta)\epsilon}\log\frac{1}{\epsilon}\log N)$, respectively, where θ is the minimum inner angle among all faces on the terrain surface. The state-of-the-art algorithm, namely SE-Oracle [42], focuses on POI-to-POI distance query where the distance query must be performed among several pre-defined POIs known apriori. It proposed an oracle for the POI-to-POI query based on a technique called Well-Separated Pair Decomposition. But, for the arbitrary point-to-arbitrary point query, it must introduce the Steiner points in the same way as SP-Oracle. In this case, SE-Oracle indexes the Steiner points in place of POIs and builds their oracle on the Steiner points. As such, it inevitably has a prohibitively large building time and space consumption. According to our experiments, it consumes more than 256GB of memory and takes more than 3 hours to build in a dataset with only 10,243 vertices. Besides, it only applies to an unweighted terrain and could not be able to apply to a weighted terrain. It also provides ϵ -approximate distance. The complexities of its building time, space consumption and query time are $O(\frac{N\log^2 N}{\epsilon^{2\beta}} + \frac{Nh\log\frac{1}{\epsilon}}{sin(\theta)\sqrt{\epsilon}}\log\frac{N\log\frac{1}{\epsilon}}{sin(\theta)\sqrt{\epsilon}} + \frac{Nh\log\frac{1}{\epsilon}}{sin(\theta)\sqrt{\epsilon}\epsilon^{2\beta}}), O(\frac{Nh\log\frac{1}{\epsilon}}{sin(\theta)\sqrt{\epsilon}\epsilon^{2\beta}})$ and $O(\frac{h}{\sin(\theta)\epsilon})$, respectively. Here h and β are two terrain related parameters in [42] and in practice, h < 30 and $\beta \in [1.5, 2]$. In conclusion, all existing index-based methods suffer from their unscalable building time and space consumption.

3.3 Other Related Studies

We review some other related studies [12, 13, 22, 23, 34, 44, 45] on the terrain surface in this section. Specifically, [12, 13] studied the kNN query processing and it proposed to use a simplified low-resolution terrain surface constructed from the original data for pruning some irrelevant regions so that the kNN queries could be accelerated. [34] proposed a Voronoi diagram-based method for kNN queries and [44] studied the monitoring of the kNN in a dynamic setting and [45] studied reverse k nearest neighbors queries. [23] studied the problem of finding the shortest geodesic path satisfying a slope constraint. Another related study is the contraction hierarchy (CH) [16, 17] which is for shortest distance and path query processing on road networks. But, we observe that it is not suitable for terrain surfaces since (1) CH requires a network as a prior input data but the terrain surface does not have. (2) An adaptation of CH to our problem is to index our base graph with CH. But, CH assumes that the graphs are significantly sparse and all vertices have very different centralities. The typical data that CH indexes is the road networks which are sparse (i.e., each vertex typically has only 2-4 neighbors) and has an intrinsic hierarchy (e.g., highway and local road). However, each vertex in our base graph has $O(\frac{1}{\sin(\theta) \cdot \epsilon^{1.5}})$ neighbors and thus, the graph is much denser and each vertex in the base graph has similar or even equivalent degree centrality and there is no hierarchy. Our base graph does not follow the requirements of CH which are necessary for the efficiency of using CH. If we apply CH to our base graph, the total estimated size of the memory will be larger than $O(\frac{N}{\sin^3(\theta) \cdot \epsilon^{4.5}})$ (which is too large). Thus, CH will incur a prohibitively large space consumption on terrain data and is not suitable for geodesic distance query processing. Besides, the state-of-the-art index-based algorithm for distance query on the base graph is *SP-Oracle* [15] which is shown to be very inefficient in [42]. It is still an open question how to efficiently index the base graph for the distance query.

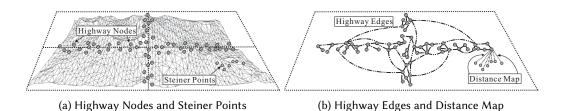


Fig. 2. Framework of EAR-Oracle

3.4 Comparison

We compare our oracle with the existing studies in terms of building time, space consumption, query time, error bound and whether they support weighted terrains or not for the arbitrary point-to-arbitrary point distance query on the terrain surface. The results are shown in Table 1. For better clarity, we omit the detailed complexities and only present a high-level comparison for each measure considered. We refer the readers to our technical report [19] for a detailed comparison with their theoretical complexities.

We highlight some comparisons in Table 1 as follows. (1) For the building time and space consumption, SP-Oracle and SE-Oracle are not scalable since they build their indexing structure upon all Steiner points introduced which are orders of magnitude more than the vertices on the terrain surface. But, our oracle has a small building time and space consumption. (2) For the query time, the Fixed Scheme, Unfixed Scheme and K-Algo have a very large query time (i.e., larger than O(N)) which is obviously much larger than those of the other three oracles (which are small constants). (3) For the error bound, we observe that each algorithm has a very small error bound. (4) Fixed Scheme, Unfixed Scheme, SP-oracle and our oracle support weighted terrains but the other two do not support them.

4 Our Proposed Algorithm: EAR-Oracle

In this section, we detail our proposed indexing structure, namely <u>Efficient Arbitrary Point-to-Arbitrary Point Geodesic Distance Oracle</u> (EAR-Oracle in short) and demonstrate our highway network-based approach which bridges distant regions and accelerates the query processing. We designed non-trivial algorithms for the highway node selection and highway edges establishment to guarantee the efficiency and the accuracy of this network. Section 4.1 overviews the algorithm framework. Section 4.2 and Section 4.3 present the two components in our oracle, namely *highway nodes* and *highway edges* of our highway network-based algorithm. Section 4.4 demonstrates our distance query processing algorithm. Section 4.5 presents the implementation details involved. Finally, in Section 4.6, we present the theoretical analysis of our oracle.

4.1 Overview: A Highway Network-based Approach

In a nutshell, our oracle is a highway network-based indexing structure, in which a highway network is proposed to bridge the distant local regions and boost the query processing. Figure 2 shows the framework of our technique. As Figure 2(a) shows, our algorithm partitions the terrain surface into disjoint regions (i.e., boxes) and carefully selects several "hub" points (marked by the shaded points), namely *highway nodes*, on the boundary of each region and we introduce several auxiliary points, namely *Steiner points*, in each region. Each highway node has a component called *distance map* which stores the distances between the highway node and all Steiner points introduced in the same region (as shown in Figure 2(b)). It is worth mentioning that although the Steiner points are introduced, they are only visible to the highway nodes in the local box and the indexing cost of them will be *lightweight*. The placement of the Steiner points and the distance map will be detailed later. All highway nodes form a *highway node set* which is a subset of the terrain vertex set *V*. Figure 2(b) also shows the whole highway network which is a sparse graph consisting of the *highway nodes* (defined by the boundaries of the boxes) and the *highway edges*, each of which connects two highway nodes.

In the query phase, we consider two types of queries. The first one is called *inner-box query* where the distance query is performed between two points in the same box. The other is called *inter-box query* where the distance query is performed between two points in two different boxes.

For the first type, the inner-box query, we adopt an online local search between the two query points in the local region defined by the box (which will be presented in detail later). Since the two query points are quite close to each other, the online local search is efficient.

For the second type, the inter-box query, we utilized the highway network and the distance map to accelerate the query processing. As such, in the query phase, the search starting from the source point s could be able to 'jump' to a distant region by using the highway network and the query processing could be largely accelerated. Specifically, we adopt the highway network and the distance map to construct a graph called *query graph* (which also contains s and t as two of its vertices) and perform Dijkstra's algorithm on this query graph to obtain the distance.

As could be understood from the above description, our oracle contains two components, namely *highway nodes* and *highway edges*, which will be present in Section 4.2 and Section 4.3, respectively.

4.2 Highway Nodes

To extract the highway nodes, we first impose a grid on the 2D x-y plane to partition the terrain surface evenly into ζ^2 boxes (or cells) and each box corresponds to a local rectangle region on the original terrain surface. In this grid, there are ζ rows and ζ columns.

Then, for each box, we select its corresponding highway nodes as follows. We find the faces which have overlap with the boundaries of the box and select all vertices of the faces as the highway nodes of this box. The highway node set $\mathcal V$ consists of the highway nodes of all boxes.

Each highway node has a *distance map*. The distance map of highway node v, denoted by M(v), stores the approximate distance $\tilde{d}_g(v,\varrho)$ for each Steiner point ϱ (i.e., each auxiliary point introduced) in the same box containing v. The introduction of Steiner points is detailed in Implementation Detail 1 in Section 4.5. The approximate distance $\tilde{d}_g(c,p)$ is the distance

between c and p in a graph called *base graph*, denoted by G_B , to be shown later in Implementation Detail 1 in Section 4.5. The distance $\tilde{d}_g(c,p)$ is always larger than or equal to $d_g(c,p)$. Note that the reason why we use the approximate distance here instead of the exact distance is that there is no existing algorithm for finding the exact geodesic distance on weighted terrain surfaces. According to existing studies [6, 10, 26], $\tilde{d}_g(c,p)$ is very close to $d_g(c,p)$. With this distance map, we could quickly find the approximate distance between v and each arbitrary point in the same box as v. Given a highway node v and the box containing v, we construct the *distance map* of v by using the A-SSAD-Box mentioned in the Implementation Detail 2 in Section 4.5.

4.3 Highway Edges

Given a set $\mathcal V$ containing all highway nodes, we build a sparse graph, namely highway network, by introducing highway edges which is a connected graph and the distance on the highway network between any two highway nodes is very close to that on the terrain surface. Before presenting the details of highway edges, we first illustrate two important concepts, namely *surface disk* and *shrunk surface disk*. Given an arbitrary point *c* on the terrain surface and a non-negative real value r, a surface disk, denoted by D(c,r), is the set of all points whose geodesic distances to c is at most r (i.e., $D(c,r) = \{p | d_q(c,p) \le r\}$). In Figure 3, there are two points c_1 and c_2 and there is one disk $D(c_1, r_1)$ which centers at c_1 and has radius r_1 and another disk $D(c_2, r_2)$ which centers at c_2 and has radius r_2 . For the weighted terrain surfaces, it is intractable to compute the exact value of $d_q(c, p)$. Thus, we use an approximate single-source all-destination algorithm to find the approximate distance $d_q(c,p)$ between the center c and another point p. Recall that $d_q(c,p)$ is the distance on the base graph which is always larger than or equal to $d_a(c, p)$. Based on the distance $\tilde{d}_a(c, p)$, we could define the *shrunk surface disk*. Given an arbitrary point *c* on the terrain surface and a non-negative real value r, a shrunk surface disk, denoted by SD(c,r), is the set of all points whose approximate distance to c is at most r (i.e., $SD(c,r) = \{p | d_q(c,p) \le r\}$). Figure 3 shows two shrunk surface disks $SD(c_1, r_1)$ and $SD(c_2, r_2)$. They are respectively contained by the surface disks $D(c_1, r_1)$ and $D(c_2, r_2)$ which respectively have the same center and radius with them. The approximate single-source all-destination algorithm to be described later in Section 4.5 will also allow us to find all highway nodes in the shrunk surface disk SD(c,r). Given two shrunk disks $SD(c_1,r_1)$ and $SD(c_2,r_2)$, we call them wellseparated if $\tilde{d}_g(c_1,c_2) \geq (\frac{2}{\epsilon}+2)\max(r_1,r_2)$, where ϵ is the error control parameter defined by the user. For any point $p_1 \in SD(c_1, r_1)$ and $p_2 \in SD(c_2, r_2)$, the approximate distance of these two points $d_q(p_1, p_2)$ could be approximated by the approximate distance of the two shrunk surface disk centers $\tilde{d}_q(c_1,c_2)$ with an ϵ bounded error guarantee according to existing studies [5, 36, 41, 42].

Based on the concept of shrunk surface disk, we present a key concept called *well-separated* disk pair decomposition (WSDPD) next. Given a set $\mathcal V$ of highway nodes on the terrain surface, we call a set O a well-separated disk pair decomposition (WSDPD) of $\mathcal V$ if O satisfies the following properties: (1) O consists of several disk pairs, each of which is a pair of shrunk surface disks on the terrain surface in the format of $(SD(c_1, r_1), SD(c_2, r_2))$. (2) For each pair $(SD(c_1, r_1), SD(c_2, r_2))$ of shrunk surface disks contained in O, the two disks are well-separated and the distance $\tilde{d}_g(c_1, c_2)$ is stored in this pair. (3) For any pair (v_1, v_2) of highway nodes, each of which is from $\mathcal V$, there is exactly one pair $(SD(c_1, r_1), SD(c_2, r_2))$ in O such that (i) v_1 is in $SD(c_1, r_1)$ and (ii) v_2 is in $SD(c_2, r_2)$.

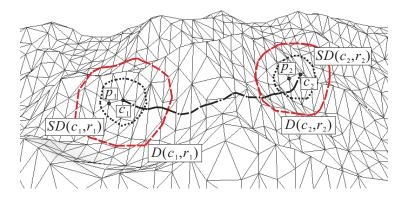


Fig. 3. Surface Disks and Shrunk Surface Disks

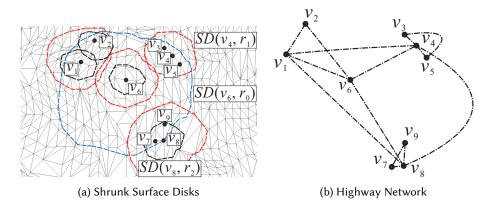


Fig. 4. WSDPD and Corresponding Highway Network

Recall that the vertices of the highway network consist of all highway nodes. Given a WSDPD O of V, we build the highway edges as follows. For each pair $(SD(c_1, r_1), SD(c_2, r_2))$ in O, we establish an edge between c_1 and c_2 and the weight of the edge is assigned to be the associated distance $\tilde{d}_g(c_1, c_2)$. We will show in Section 4.6 that the highway network is a connected and sparse graph and the distance between any two highway nodes on the highway network is very close to their distance on the base graph with a very small error bound. Consider the example in Figure 4. There are totally 9 highway nodes, namely $v_1, v_2, ..., v_9$. Figure 4(a) shows all shrunk surface disks involved in the WSDPD of all highway nodes. For each disk pair in the WSDPD, we establish a highway edge and the final highway network has all highway nodes as its vertices and has all highway edges established as its own edges. The highway network in the example is shown in Figure 4(b).

The only issue left is how to build the WSDPD for the highway node set \mathcal{V} . We adopt an existing method in SE-Oracle [42] to obtain this WSDPD. In our case, it treats all highway nodes as the POIs when we apply the building method of SE-Oracle and we adopt the shrunk surface disk in place of the surface disk in the original method and we replace the SSAD algorithm in the original method with our A-SSAD-Disk (to be introduced in Implementation Detail 2 later). Then, we extract the second component in SE-Oracle which is a pair set containing several pairs of shrunk surface disks. Finally, we put all pairs of disks

in the pair set into our WSDPD. Our theoretical analysis in Section 4.6 shows that the size of the WSDPD is linear to the number of highway nodes. It is worth mentioning that the techniques in [42] (involved in the highway edge construction) and [4] (involved in our base graph construction) are only utilized as off-the-shelf tools to handle the sub-tasks in our overall innovative idea which has its own challenges and innovations.

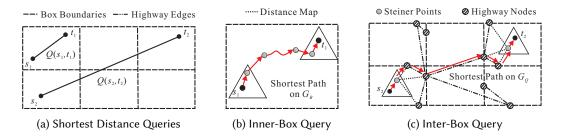


Fig. 5. Query Processing for the Inner-Box and Inter-Box Queries

4.4 Distance Query Processing

For the inner-box query where the source point s and the destination point t are located in the same box, we apply the A-SSAD-Query method mentioned in the Implementation Detail 2 in Section 4.5 to obtain the distance $d_q(s,t)$ as the output. For the inter-box query where the source point s and the destination point t are located in different boxes, we perform the query processing as follows. First, we find the face f_s containing s and build a directed graph G_s as follows. We insert s as a new vertex into G_B and establish an edge from s to each Steiner point ϱ on f_s into G_B and the weight of the edge is assigned to be $d_e(s,\varrho) \cdot w(f_s)$, where $d_e(s, \rho)$ denotes the Euclidean distance between s and ρ . We introduce the Steiner points in each face with the method in Implementation Detail 1 in Section 4.5. Let $\kappa = 2(m+1)$ be a constant. To ensure the theoretical bound for two close query points locating in different boxes, we introduce a sub-graph G_s^{κ} of G_B which is induced by all vertices on G_B within κ hops from s. The proof will be presented later in Section 4.6. Next, we obtain a directed graph G_s which is assigned to be G_s^{κ} . Finally, for each highway node v in the box containing s and each Steiner points ϱ on f_s , we (1) establish an edge e from ϱ on f_s to v, (2) assign the weight of the edge to be the distance from ϱ to v in the distance map of v, and (3) insert the vertex v and the edge e into G_s . Similarly, we could obtain a directed graph G_t for the destination point t but all edges in the reverse direction such that the approximate shortest paths from s to t could be found in the union graph. Then, we merge the highway network \mathcal{G} , \mathcal{G}_s and \mathcal{G}_t together and obtain a graph \mathcal{G}_O . Finally, we perform a Dijkstra's algorithm with s as the source and t as the destination and return the s-t distance on G_O .

Consider the example as shown in Figure 5. Figure 5(a) shows two shortest distance queries. The first query $Q(s_1, t_1)$ is an inner-box query. Figure 5(b) shows the path that A-SSAD-Query finds in the base graph G_B which contains a sequence of Steiner points and the length of the path will be the distance returned. The second query $Q(s_2, t_2)$ is an inter-box query and the shortest path of them passes through the highway network. Figure 5(c) shows the shortest path from s_2 to t_2 in the graph G_Q (which is merged from G_s , G_t and the highway network G_s) and the length of the path will be the distance returned. This path could be efficiently found by performing a shortest path query on G_Q since the size of G_Q is very small compared with the base graph G_B .

4.5 Implementation Details

This section presents the implementation details of the *EAR-Oracle* as follows.

Implementation Detail 1: The introduction of Steiner points and the construction of base graph. The base graph G_B is constructed as follows. We first introduce the Steiner points on each face f through a bisector-fixed scheme. For each angle bisector of the given face f (which is a triangle), we uniformly introduce m points on the bisector. After placing m Steiner points on each bisector, for each pair of adjacent faces f and f', we introduce a Steiner edge between each Steiner point ϱ on f and each Steiner point ϱ' on f' if the bisectors that they lie on satisfy a certain property. The weight of each Steiner edge is calculated by using the so-called Snell's Law method in [4]. For the sake of space, we refer the readers to [4] for the detailed operations of building the Steiner edges. It is worth mentioning that although we build a base graph with Steiner points introduced, we do not build any indexing structure upon the base graph. This is the reason why our oracle is scalable in terms of building time and space.

Implementation Detail 2: The approximate single-source all destination algorithm (A-SSAD). The algorithm first introduces a new vertex which is the source point *c* into the base graph G_B . Then, it introduces a Steiner edge from c to each Steiner point ϱ on f. The weight of the edge is assigned to be $d_e(c,\varrho) \cdot w(f)$, where f is the face containing c and $d_e(c,\varrho)$ denotes the Euclidean distance between c and ρ . Then, this algorithm simply visits all vertices on G_B by using a Dijkstra's algorithm with c as the source vertex. The A-SSAD algorithm has three variants, namely A-SSAD-Disk, A-SSAD-Box and A-SSAD-Query. A-SSAD-Disk starts from a given source point c and terminates when a given disk SD(c, r) is fully visited and returns the list containing all highway nodes within the disk. A-SSAD-Box starts from a given source point c and terminates when all Steiner points in a given box are fully visited and returns the distance $\tilde{d}_a(c,\rho)$ from c to each Steiner point ρ in the box. A-SSAD-Query starts from a given source point s and terminates when the given destination point t is visited. In the A-SSAD-Query, when the face containing t is visited, besides all Steiner points and Steiner edges introduced in the original A-SSAD algorithm, it introduces an additional surface point t and establishes a Steiner edge connecting t and each Steiner point in the face. It finally returns the distance $\tilde{d}_{q}(s,t)$ in the graph G_{B} by using Dijkstra's algorithm.

4.6 Theoretical Analysis

Due to the complex geometric property of terrain surfaces, it is challenging to analyze the theoretical bounds for *EAR-Oracle* and its performance varies on different datasets. To conduct insightful theoretical analysis , we introduce several parameters to the analysis. Theses parameters all have clear physical meanings and could give a guidance for the setting of *EAR-Oracle* on different datasets. For the sake of space, please refer to our technical report [19] for the detailed study on the parameters. Section 4.6.1 introduces these parameters and their notations. Section 4.6.2 and Section 4.6.3 present the analysis of the building time and space consumption, and the analysis of query time and accuracy, respectively.

4.6.1 Notations.

Let m denote the number of Steiner points placed on each bisector and N denote the number of vertices on the terrain surface. The error control parameter is denoted by ϵ . Recall that the number of boxes is denoted by ζ^2 (i.e., ζ is the square root of the number of boxes). α is the maximum ratio of faces inside a box (which is defined to be the total number of faces inside a box divided by the total number of faces in the terrain). Let \mathcal{X} denote the set containing all distinct x coordinate values of all vertices in V (i.e., $\mathcal{X} = 0$).

m	Number of Steiner points introduced on each bisector.					
ϵ	User-defined error control parameter.					
ζ	Square root of the number of boxes.					
α	Maximum ratio of faces inside a box.					
d_M^+	Maximum side length of the projected terrain surface.					
d_M^-	Side length of the minimum square.					
λ	Maximum number of highway nodes covered by a minimum square.					
V	The vertex set containing all highway nodes.					
G_B	The base graph in EAR-Oracle.					

Table 2. Notations

 $\{x_v|v\in V\}$). Let $\mathcal Y$ denote the set containing all distinct y coordinate values of all vertices in V (i.e., $\mathcal Y=\{y_v|v\in V\}$). Let d_M^+ denote the maximum side length of the terrain surface projected in x-y plane (i.e., $d_M^+=\max\{\max_{x_1,x_2\in X}|x_1-x_2|,\max_{y_1,y_2\in \mathcal Y}|y_1-y_2|\}$). Let d_M^- denote $\min\{\min_{x_1,x_2\in X}|x_1-x_2|,\min_{y_1,y_2\in \mathcal Y}|y_1-y_2|\}$. A square with side length d_M^- is called a minimum square and it is regarded as the unit square of the projected terrain surface. Figure 6 shows an example of d_M^+ and d_M^- . A, B and C are three terrain vertices and they are projected onto x-axis and y-axis, respectively. Since y_B and y_C have the same y-coordinate values, they will be considered as a single value. d_M^- is $y_A - y_B(y_C)$ and d_M^+ is $x_C - x_B$ in this example. We use y to denote the ratio of d_M^+ to d_M^- . Therefore, a line segment crosses the terrain surface will contain O(y) minimum squares with length d_M^- . The maximum number of highway nodes covered by a minimum square is denoted by λ . The highway node set is denoted by $\mathcal V$ and the base graph in EAR-Oracle is denoted by G_B . Table 2 highlight some important notations for reference.

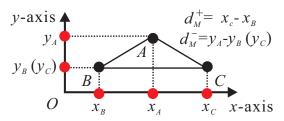


Fig. 6. Geometry Interpretation of d_{M}^{-} and d_{M}^{+}

4.6.2 Building Time and Space Consumption

Lemma 1. There are O(mN) Steiner points on the base graph G_B and G_B could be constructed in $O(m^2N)$ time.

Proof Sketch. There are O(N) faces on the terrain surface and each face has exactly three bisectors. For each bisector, m Steiner points will be introduced and thus, the total number of Steiner points is O(mN). To obtain the base graph G_B , O(m) Steiner edges will be established for each Steiner point. Thus, the construction time of the Steiner graph is $O(m^2N)$. For the sake of space, please refer to our technique report [19] for detailed proof.

Lemma 2. The highway node set V contains $O(\lambda \gamma \zeta)$ highway nodes and each box has $O(\frac{\lambda \gamma}{\zeta})$ corresponding highway nodes.

PROOF. We call a line segment a boundary line if (1) the line segment is axis-parallel, (2) it overlaps with the boundary of at least one box and (3) the two end points lies on the boundary of the projected terrain surface. By the geometric property, a boundary line with the length d_M^+ has overlap with at most $O(\gamma)$ minimum squares.

By the definition of λ (see Section 4.6.1 for its definition), each minimum square covers at most λ highway nodes. Thus, a boundary line has $O(\lambda \gamma)$ corresponding highway nodes. Since we have exactly ζ boxes in a single row (reps. column), the number of boundary lines is $2 \cdot (\zeta + 1)$. Thus, the total number of highway nodes is $O(\lambda \gamma 2 \cdot (\zeta + 1)) = O(\lambda \gamma \zeta)$.

For each box, it has four sides. Consider the side with largest side length. The length of this side is $\frac{d_M^+}{\zeta}$ and it passes through at most $\frac{d_M^+}{d_M^-\zeta}$ minimum squares. Since each minimum square contains at most λ highway nodes, the number of corresponding highway nodes for a single side is at most $\frac{\lambda \gamma}{\zeta}$. Thus, each generated box has $O(\frac{\lambda \gamma}{\zeta})$ corresponding highway nodes.

Lemma 3. The building time and space consumption of the distance map are $O(\lambda \gamma \zeta m N \log(mN))$ and $O(\frac{m\lambda \gamma N}{\zeta})$, respectively.

Proof. The distance map contains distances between each highway node and the Steiner points in its corresponding box. For each highway node, we invoke the A-SSAD-Box algorithm to compute the distance map. Let \mathcal{V}_{box} be the corresponding highway node set of a box. The building time and space consumption of the distance map are $O(|\mathcal{V}| \cdot T_A)$ and $O(|\mathcal{V}_{box}| \cdot n_S)$, where T_A denotes the running time of A-SSAD-Box algorithm and n_S denotes the number of Steiner points. By Lemma 2, we obtain that $|\mathcal{V}|$ is $O(\lambda\gamma\zeta)$ and $|\mathcal{V}_{box}|$ is $O(\frac{\lambda\gamma}{\zeta})$. Then, we analyze T_A and T_S as follows. Since A-SSAD-Box is a Dijkstra's algorithm on the sub-graph of our base graph, we obtain that T_A is $O(mN\log(mN))$ and T_S is O(mN) by Lemma 1. Thus, we obtain that the building time and space consumption of distance map are $O(\lambda\gamma\zeta mN\log(mN))$ and $O(\frac{m\lambda\gamma N}{\zeta})$, respectively.

The complexities of building time and space consumption of *EAR-Oracle* in Theorem 1 and Theorem 2, respectively.

Theorem 1. Give a terrain surface T. Let h be a terrain-related constant and β be the intrinsic dimension of T. The building time of applying EAR-Oralce on T is $O(\lambda\gamma\zeta mN\log(mN) + \frac{N\log(N)}{\epsilon^{2\beta}} + Nh\log N + \frac{Nh}{\epsilon^{2\beta}})$.

Proof. The building time of *EAR-Oracle* consists of three parts: (1) Base graph (2) Highway nodes (including highway nodes extraction and distance map construction) (3) Highway edges.

For the first part, by Lemma 1, the base graph could be constructed in $O(m^2N)$ time.

For the second part, to extract all highway nodes, we adopt a grid-imposing algorithm which runs in $O(\log(\zeta)N)$ time. For the sake of space, we refer the readers to our technical report [19] for details. By Lemma 3, we obtain the distance map could be constructed in $O(\lambda \gamma m N \log(m N))$ time.

For the last part, highway edges construction, we combine (a) Theorem 3 in [42] (which shows the building time and space consumption of *SE-Oracle*), (b) the fact that the POIs that *SE-Oracle*s indexes in our case are the highway nodes, (c) the technique that we substitute the original surface disk (resp. SSAD algorithm) in the original *SE-Oracle* with our shrunk

surface disk (resp. A-SSAD-Disk) and finally, we obtain that the time complexity of our highway network generation is $O(\frac{N\log(N)}{\epsilon^{2\beta}} + Nh\log(N) + \frac{Nh}{\epsilon^{2\beta}})$. By combining the above results, we obtain that the build time of applying *EAR-Oracle*

By combining the above results, we obtain that the build time of applying *EAR-Oracle* on T is: $O((m^2 + \log(\zeta))N + \lambda \gamma \zeta m N \log(mN) + \frac{N \log(N)}{\epsilon^{2\beta}} + Nh \log(N) + \frac{Nh}{\epsilon^{2\beta}})$. For simplicity we omitted the first term in the big O notation since m, $\log(\zeta)$ are relatively small compared with other terms.

Theorem 2. Give a terrain surface T. Let h be a terrain-related constant and β be the intrinsic dimension of T. The space consumption of applying EAR-Oralce on T is $O(\frac{m\lambda\gamma N}{\zeta} + \frac{Nh}{\epsilon^{2\beta}})$.

PROOF. The space consumption of *EAR-Oracle* contains two components: (1) Base graph. (2) Highway nodes (including the distance map) and (3) Highway edges.

For the first part, by Lemma 1, we obtain that the space consumption of the base graph is $O(m^2N)$.

For the second part, by Lemma 3, we obtain the space consumption of the distance map is $O(\frac{m\lambda\gamma N}{r})$.

For the last part, highway edges, we combining (a) Theorem 3 in [42] (which shows the building time and space consumption of SE-Oracle), (b) the fact that the POIs that SE-Oracle indexes in our case are the highway nodes and finally, we obtain that the space complexity of the highway network is $O(\frac{Nh}{e^{2B}})$.

By combining the space consumption of the above components, we obtain that the space complexity of *EAR-Oracle* is $O(m^2N + \frac{m\lambda\gamma N}{\zeta} + \frac{Nh}{\epsilon^{2\beta}}) = O(\frac{m\lambda\gamma N}{\zeta} + \frac{Nh}{\epsilon^{2\beta}})$ since m is a small constant.

According to the existing study [42], h and β are small constants and h < 30 and $\beta \in [1.5, 2]$ in their experimental study.

4.6.3 Query Time and Accuracy

LEMMA 4. The highway network G in EAR-Oracle is a connected graph. Let $d_G(u, v)$ denote the shortest distance between any two vertices u and v in G. For any pair of highway nodes v_1 and v_2 , $d_G(v_1, v_2) \leq (1 + \epsilon)\tilde{d}_a(v_1, v_2)$, where ϵ is a user-defined error bound.

Proof. We recall the **Lemma 1.6** in [36] as follows:

Lemma 5. Given a set V of points and a function $d(\cdot,\cdot)$ for measuring the pairwise distances of the points in V. Let $\mathcal P$ denote the node pair set of the SE-Oracle constructed on V by using $d(\cdot,\cdot)$ as the distance metric with the error parameter equal to ϵ . The graph $\mathcal G$ (with V as its vertices and its edges $E = \{(c_x, c_y) | (x, y) \in \mathcal P\}$, where c_x and c_y denote the centers of the nodes x and y) is connected and $d_{\mathcal G}(v_1, v_2) \leq (1 + \epsilon) d(v_1, v_2)$ for any $v_1, v_2 \in V$.

By applying Lemma 5 to our highway network \mathcal{G} (in our case, V is the highway node set \mathcal{V} and the function $d(\cdot, \cdot)$ is the approximate distance metric $\tilde{d}_g(\cdot, \cdot)$) on the base graph G_B , \mathcal{G} is a connected graph and $d_{\mathcal{G}}(v_1, v_2) \leq (1 + \epsilon)\tilde{d}_g(v_1, v_2)$ for any two vertices v_1 and v_2 in \mathcal{G} . \square

Lemma 6. Given a terrain surface T and two arbitrary surface points s, t on T. Let k be the number of faces passed by the geodesic shortest path $\Pi_g(s,t)$ and L_{max} be the maximum edge length of the terrain surface. The approximate distance returned by the base graph $\tilde{d}_g(s,t) \leq d_g(s,t) + \frac{k}{m+1}L_{max}$.

Proof Sketch. The maximum length of a bisector is L_{max} . Since each bisector is evenly partitioned by m Steiner points, the length of each partition is at most $\frac{1}{m+1}L_{max}$. From the

Proc. ACM Manag. Data, Vol. 1, No. 1, Article 14. Publication date: May 2023.

triangle inequality, we observe that the distance error of each face is an additive error and it equals to the length of one bisector partition. $\Pi_g(s,t)$ passes k faces and thus, its distance error is $\frac{k}{m+1}L_{max}$. For the sake of space, please refer to our technique report [19] for a detailed proof.

Consider a path from s to t in the query graph G_Q (for inter-box query processing in Section 4.4) and we order the vertices on the path in the ascending order of their distance to s. We define the first (resp. last) vertex on the path which is also in \mathcal{G} to be the escape point (i.e., the point escape from s), denoted by v_{es} (resp. the entrance point (i.e., the point entrance into t), denoted by v_{en}).

With the lemmas above, we are ready to present the overall distance error bound of *EAR-Oracle*.

Theorem 3. Given a terrain surface T and two arbitrary surface points s, t on T, the approximate distance returned by EAR-Oracle $d(s,t) \leq (1+\epsilon)(d_g(s,t)+2\delta)$, where δ is a small additive error compared with $d_g(s,t)$.

Proof. The distance query could be divided into two categories. We prove the error bound for each of them as follows:

- (1) For inner-box queries, the approximate distance will be returned by performing A-SSAD-Query algorithm on base graph G_B . According to [26], we obtain that $d(s,t) \le d_q(s,t) + \delta$.
- (2) For inter-box queries, the distance will be calculated by querying the query graph G_Q . Let v_1, v_2 be the highway nodes corresponding to the escape and entrance points, respectively. Recall that $\kappa = 2(m+1)$ is a m related constant. According to the construction of query graph G_Q , G_s (resp. G_t) contains the Steiner points which is at most κ hops away from S_t (resp. S_t). Let S_t be the number of faces passed by the geodesic path from S_t to S_t .

If $k \le 2\kappa$, t will be covered by the union of G_s and G_t , so the approximate distance query is equivalent to query the base graph. Thus, we obtain that $d(s,t) \le d_q(s,t) + \delta$.

For the case of $k>2\kappa$, d(s,t) could be divided into three subpaths: s to v_1 (subpath in G_s), v_1 to v_2 (subpath in highway network \mathcal{G}) and v_2 to t (subpath in G_t). By Lemma 4, $d_{\mathcal{G}}(v_1,v_2)\leq (1+\epsilon)\tilde{d}_g(v_1,v_2)$ and thus, $d(s,t)\leq \tilde{d}_g(s,v_1)+(1+\epsilon)\tilde{d}_g(v_1,v_2)+\tilde{d}_g(v_2,t)\leq (1+\epsilon)(\tilde{d}_g(s,v_1)+\tilde{d}_g(v_1,v_2)+\tilde{d}_g(v_2,t))$. These three subpaths form a surface path $\pi_g(s,t)=\{s,...,v_1,...,v_2,...,t\}$ on base graph G_B . Let $d'_g(s,t)$ be the length of $\pi_g(s,t)$. Let L_{max} be the largest edge length among all edges of the terrain surface, we obtain that $d'_g(s,t)\leq d_g(s,t)+\delta+4L_{max}$ by geometry property (for the sake of space, we refer the readers to our technique report [19] for details). Thus, we have that $d(s,t)\leq (1+\epsilon)d'_g(s,t)\leq (1+\epsilon)(d_g(s,t)+\delta+4L_{max})$. According to Lemma 6 and the definition of κ , we further obtain that $\delta=\frac{k}{(m+1)}L_{max}>\frac{1}{(m+1)}\cdot 4(m+1)L_{max}=4L_{max}$ and thus, $d(s,t)\leq (1+\epsilon)(d_g(s,t)+2\delta)$.

By combining (1) and (2), we obtain that the distance d(s,t) returned by *EAR-Oracle* is at most $(1 + \epsilon)(d_q(s,t) + 2\delta)$.

According to existing studies [6, 10, 26], δ is a very small value compared with $d_g(s,t)$. It should be mentioned that although our theoretical results on the accuracy is inspired from that in [42], we deal with a more general problem and our results are extension and generalization of that in [42]. The result in [42] only holds for distance queries between two pre-defined POIs on unweighted terrain. In contrast, we derived more general results on distance queries between two arbitrary points on weighted terrains which involves the two challenges: (a) extending the accuracy guarantee from pre-defined POIs to arbitrary points

is not trivial and (b) the exact distance between two arbitrary points on weighted terrain cannot be efficiently derived as unweighted terrain, so we adapted Shrunk Surface Disks to address it. Besides, we utilized [4] to process an inner-box query solely and its analysis is a very minor part of our theoretical analysis.

Theorem 4. Given two arbitrary points s and t on a terrain surface T, the time of querying EAR-Oracle is $O(\lambda \gamma \zeta \log(\lambda \gamma \zeta))$.

Proof. We prove the query time for inner-box and inter-box queries as follows:

- (1) The inner-box queries are processed by the A-SSAD-Query algorithm. It performs a Dijkstra's algorithm inside a box. A-SSAD-Query starts from s and terminates until t is reached. Since s and t in the same box, according to the definition of α (see Section 4.6.1), the number of Steiner points within a box is $O(\alpha mN)$. Thus, the time complexity of each inner-box query is $O(\alpha mN \log(\alpha mN))$.
- (2) For inter-box queries, with the help of the distance map, the distance between each pair of Steiner point and highway node in the same box could be retrieved in constant time. There are 3m Steiner points on each face and by Lemma 2, each box boundaries pass through $O(\frac{\lambda y}{\zeta})$ highway nodes. Thus, the connection between G_s , G_t and highway network G_t could be established in $O(\frac{m\lambda y}{\zeta})$ time. In addition, we need to add all Steiner points which is at most K_t hops away from K_t and K_t . Since each face has at most three neighbors, the number of faces within K_t hops to K_t or K_t is K_t to K_t of K_t in K_t the points in K_t of K_t is K_t to K_t in K_t distributed by the construction of K_t in Section 4.4, we obtain the size of K_t is K_t in K_t distributed by K_t in K_t in Section 4.4, we obtain the size of K_t is K_t in K_t in K

By combining (1) and (2), we obtain that the query processing time of *EAR-Oracle* is $\max\{O(\alpha mN\log(\alpha mN)), O(\lambda\gamma\zeta\log(\lambda\gamma\zeta))\}$. The value of α is related to the skewness of the terrain surface and is a small real value. Since inner-box queries has spatial locality and they are only a minority of all arbitrary point-to-arbitrary point queries (i.e., $\frac{1}{\zeta^2}$), the interbox query time dominates the inner-box query time. Thus, we obtain the query time of *EAR-Oracle* is $O(\lambda\gamma\zeta\log(\lambda\gamma\zeta))$.

Table 3 shows the average query time of inner-box and inter-box queries of *EAR-Oracle* under the default setting. We randomly generate 1000 queries for both query types. For small datasets, they are both very efficient since the number of vertices is limited. However, for large datasets, inter-box queries require much more query time and dominate inner-box queries. This fact supports our conclusion and thus, we obtained the query time complexity above.

Finally, we summarize our theoretical results as follows.

Theorem 5. The time complexity, space consumption, query time of EAR-Oracle are $O(\lambda\gamma\zeta mN\log(mN) + \frac{N\log(N)}{\epsilon^2\beta} + Nh\log(N) + \frac{Nh}{\epsilon^2\beta})$, $O(\frac{m\lambda\gamma N}{\zeta} + \frac{Nh}{\epsilon^2\beta})$, $O(\lambda\gamma\zeta\log(\lambda\gamma\zeta))$ and the multiplicative error bound and the additive error bound of EAR-Oracle are ϵ and 2δ , respectively.

Proof. By Theorem 1, Theorem 2, Theorem 3 and Theorem 4, we obtain the theorem. □

Dataset	F	Region Covered	Inner-Box (ms)	Inter-Box (ms)	ζ	$ \mathcal{V} $	Ratio (% w.r.t. N)
Horst Mountain (HM) [37]	1,488	$15 \mathrm{km}^2$	0.11	0.99	16	352	44.4%
BigMountain (BM) [37]	2,772	29 km ²	0.60	1.45	16	455	31.6%
HeadLightMountain (HM) [37]	4,771	49 km ²	1.82	2.07	16	587	23.8%
RobinsonMountain (RM) [37]	7,200	71 km ²	2.66	3.70	16	769	20.8%
GunnisonForest (GF) [37]	199,998	10,038 km ²	11.88	286.35	256	19,928	19.8%
LaramieMountain (LM) [37]	199,996	12,400 km ²	10.98	245.33	256	19,322	19.2%
BearHead (BH) [22, 41, 42]	292,914	140 km ²	23.18	219.32	256	24,302	16.5%
EaglePeak (EP) [22, 41, 42]	325,713	150 km ²	29.21	326.12	256	23,687	14.4%

Table 3. Dataset Statistics, Inner/Inter-Box Query Time, Highway Node Statistics

5 Experiment

This section presents the experiments of this work. Section 5.1 presents the setting of our experiment including the datasets, algorithms and measures, etc. Section 5.2 presents the experimental results.

5.1 Experimental Setting

We conducted our experiments on a Linux machine with 3.60GHz Intel Xeon Gold 5122 CPU and 256 GB memory. All algorithms were implemented in C++. Some geometric operators (i.e., surface mesh processing, plane rotation, and etc.) were implemented by using the Computational Geometry Algorithms Library (CGAL v5.3) [38]. The geodesic shortest distance (exact shortest distance on unweighted terrain surfaces) was calculated by the triangulated surface mesh shortest path package [24].

Datasets. Following the existing studies, we adopted several real datasets from existing studies [22, 41, 42]. Besides, we collected some more real datasets from the United States Geological Survey (USGS) system [37]. These datasets are digital elevation models and were processed with meshlab [9]. They correspond to real terrain surfaces with different sizes and different regions. The statistics of each dataset could be found in Table 3. Note that these datasets only give the information of vertices, edges and faces and do not contain the weight information of each face. For the experiment on the weighted terrain surface, we adopted the method in [39] to generate the weight for each face.

Algorithms. We consider both on-the-fly algorithms and index-based algorithms. For the on-the-fly algorithms, we consider *Fixed Scheme* [26], *Unfixed Scheme* [4] and *K-Algo* [22] which are the state-of-the-art approximate on-the-fly algorithms with an accuracy guarantee. For the index-based algorithms, we consider *SE-oracle* [42] which is the state-of-the-art index-based algorithm and it dominates any other index-based algorithm in terms of building time, space consumption, query time and accuracy according to [42].

Factors and Measures. We considered four factors in this paper, namely the data size (the number of faces of the terrain surface), ϵ (the error parameter given by the user), ζ (the square root of the number of boxes on the terrain surface) and m (the number of Steiner points placed on each bisector). For the sake of space, the details of the parameter setting are discussed in our technical report [19]. Here, we show the default values of all factors: we set $\epsilon = 0.2$ and m = 5 as the default values for ϵ and ϵ and ϵ and ϵ the amount, ratio of the highway nodes for all datasets are shown in Table 3. We tested the values of ϵ and ϵ on BM dataset. In BM dataset, ϵ and ϵ and ϵ and ϵ 18432.0. Please note that they are very loose bounds for theoretical analysis. Four measures are considered in this paper, namely *building time* (i.e., the construction time of the indexing structure), *space consumption* (i.e., the memory consumption of the indexing structure), *query time* (the running time of answering a distance query) and the *relative error*

(the empirical error of the distance returned by the algorithms). Note that each query time was reported as the average among 100 queries tested.

Query Generation. In this paper, we studied the arbitrary point-to-arbitrary point distance query. For each distance query, we randomly selected two arbitrary points, one of which as the source and the other as the destination. We first randomly generate two points $p_1(x_1, y_1, 0)$, $p_2(x_2, y_2, 0)$ bounded by the projection of the terrain surface on the 2D x-y plane. Then, we find the corresponding surface point s and t with the same x and y coordinate values with p_1 and p_2 , respectively.

5.2 Experimental Results

In this section, we report our experimental results. Section 5.2.1 and Section 5.2.2 present the results on the unweighted and weighted terrain surfaces, respectively. Finally, Section 5.2.3 presents the benefit of using *EAR-Oracle*. Please note that we do not show the result of an algorithm if it ran out of our memory budget (i.e., 256GB).

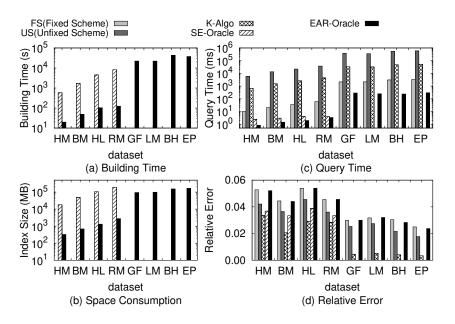


Fig. 7. Experimental Results on Unweighted Terrain Datasets

5.2.1 Results on Unweighted Terrain Figure 7 shows the experimental results on unweighted terrain datasets under the default parameter setting. As the figure shows, SE-Oracle could not scale up to large datasets. We observed the following results: (1) EAR-Oracle outperforms SE-Oracle by more than 1 order of magnitude in terms of building time and space consumption and it could also scale up to large datasets but SE-Oracle could not handle. (2) EAR-Oracle has the smallest query time for each tested dataset and significantly outperforms all onthe-fly algorithms. (3) Each tested algorithm has a very small relative error which is much smaller than the default theoretical error bound which is 0.2. EAR-Oracle only indexes the highway nodes rather than Steiner points and thus, its building time and memory usage are significantly less than SE-Oracle. The indexing structure of EAR-Oracle is lightweight

and thus, its query time is much smaller than on-the-fly algorithms which perform distance queries on large Steiner graphs containing all Steiner points.

Scalability Test. We tested the selected algorithms on five different terrain datasets with various number of faces (i.e., 0.2M, 0.4M, 0.6M, 0.8M, 1.0M) under the default setting. They correspond to 5 sub-regions of a high-resolution EaglePeak (EP) dataset from the existing study [42] (which has about 2.8 millions of faces). Figure 8 shows the results. We have the following observations: (1) *SE-Oracle* ran out of memory space for a small dataset with only 0.2M faces while *EAR-Oracle* could scale up to a large dataset with 1 million faces. The building time, memory consumption and query time of *EAR-Oracle* increase when the number of faces increases. (2) The query time of *EAR-Oracle* is significantly smaller than all on-the-fly algorithms and when the number of faces increases, the query times of *EAR-Oracle* and on-the-fly algorithms increase. (3) The relative error of each tested algorithm is very small compared with the default theoretical error bound.

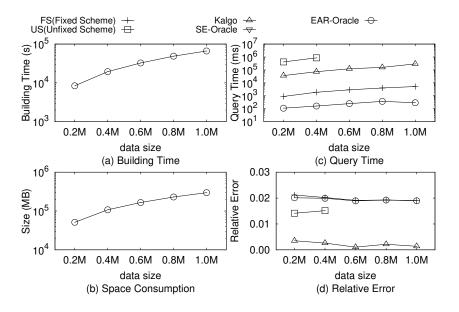


Fig. 8. Scalability Test on EP Dataset

Effect of ϵ . We tested the selected algorithms with five different values of ϵ from {0.05, 0.1, 0.15, 0.2, 0.25} on the BigMountain dataset. The results are shown in Figure 10. According to these results, we observed that: (1) The building time and space consumption of EAR-Oracle are significantly smaller than those of SE-Oracle. (2) When the value of ϵ increases, the building time and the space consumption of SE-Oracle decrease and those of EAR-Oracle decrease slightly also. (3) EAR-Oracle has the smallest query time among all tested algorithms. The query times of EAR-Oracle has the smallest query time among all tested algorithms. The query times of EAR-Oracle decrease when EAR-Oracle decrease when EAR-Oracle decrease when EAR-Oracle decrease when EAR-Oracle setting of EAR-Oracle error of each tested algorithm is smaller than the corresponding parameter setting of EAR-Oracle setting of EAR-Oracle and EAR-Oracle and EAR-Oracle and EAR-Oracle and EAR-Oracle and EAR-Oracle and the size of the highway network (for EAR-Oracle). When EE-Oracle and EE-Oracle and Steiner points, the size and processing time of WSDPD and the size of highway network EE-Oracle will decrease.

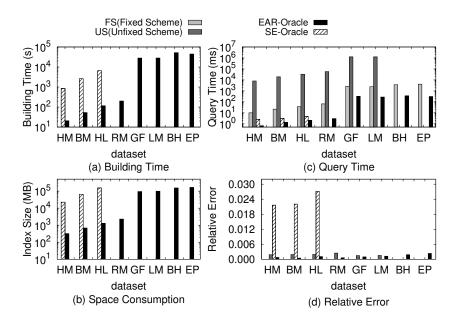


Fig. 9. Experimental Results on Weighted Terrain Datasets

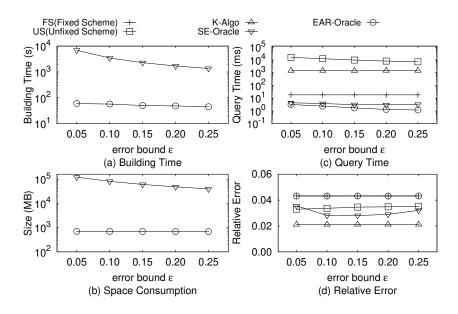


Fig. 10. Effect of ϵ on BigMountain Dataset

Effect of ζ . We tested selected algorithms with different values of ζ from $\{4, 8, 16, 32, 64\}$ (i.e., the correspondence quadtree depths are $\{2, 3, 4, 5, 6\}$) on the GunnisonForest (simplified) dataset. Figure 11 shows all results obtained. We have the following observations: (1) When ζ increases, the building time of *EAR-Oracle* increases but the space consumption decreases first and then slightly increases. (2) The query time of *EAR-Oracle* increases when ζ increases.

The query time of other tested algorithms remains since ζ only affects *EAR-Oracle*. (3) All tested algorithms have a very small relative error compared with the default value of ϵ . When ζ increases, the size of distance map rapidly decreases but the size of highway network and WSDPD increases. For query time, more highway nodes imply a larger query graph size and a longer query time. When |V| is close to |V|, the query time of *EAR-Oracle* becomes $O(\lambda \gamma |V| \log(\lambda \gamma |V|))$ which is comparable to the complexity of *Fixed Scheme*.

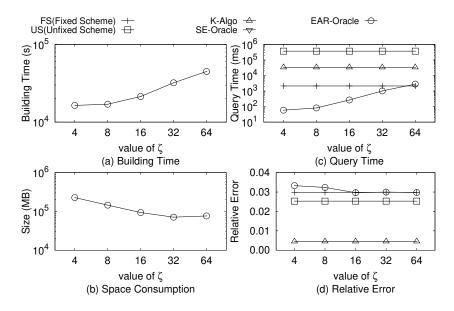


Fig. 11. Effect of ζ on GunnisonForest (simplified) Dataset

Effect of m. We tested the selected algorithms with different values of m from $\{3, 4, 5, 6, 7\}$ on the BigMountain dataset. The experiment results are shown in Figure 12. We observed that: (1) The building time and the space consumption of EAR-Oracle significantly outperform SE-Oracle. Besides, the two measures increase when m grows up. (2) EAR-Oracle has the smallest query time among all tested algorithms. The query times of Fixed Scheme and SE-Oracle increase when m grows up while the query time of other tested algorithms remains. (3) All tested algorithms have a very small relative error which is much smaller than the default error bound. These results are consistent with our theoretical analysis since the query graph is lightweight and only contains Steiner points within κ hops away from query source and destination.

Breakdown of Query Time We also studied the breakdown of the query time of *EAR-Oracle*. The query time of *EAR-Oracle* consists of two parts: (1) Query graph construction time and (2) Query graph processing time. Figure 13(a) shows the results of breakdown of query time under the default parameter setting. From the results, we observed that: (1) The query graph construction time is only a small part of the entire query time and it is very small even for a dataset with 1 million faces. (2) The query graph processing time is the major part of the query time and it dominates the query graph construction time. The query graph construction benefits from the distance map and thus, it is very efficient.

Effect of Query Distance We studied the effect of query distance on GF dataset. We generated 10 groups of distance queries, namely $Q_0, Q_1, ..., Q_9$. Each group consists of 100 distance

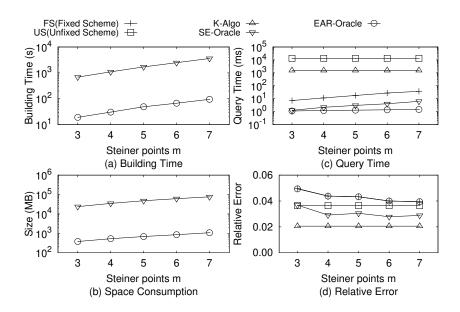


Fig. 12. Effect of m on BigMountain Dataset

queries and for group Q_i where $i \in [0, 8]$, the maximum shortest distance in Q_i is smaller than the minimum shortest distance in Q_{i+1} . The experimental results are shown in Figure 13(b). Note that *SE-Oracle* ran out of memory on GF dataset. We observe that the query time increases when the distance increases and *EAR-Oracle* outperforms the other tested algorithms. Due to limited space, we refer the readers to [19] for the query generation method and the experimental result on a smaller dataset.

- 5.2.2 Results on Weighted Terrain We also tested the selected algorithms on weighted terrain surface under the default setting. For SE-Oracle, we adapted it by applying the Shrunk Surface Disk technique introduced in Section 4.3 such that it could be used for weighted terrain surfaces. We selected the results from Fixed Scheme as the pivot for relative error calculation since there is no algorithm could find exact shortest distances on weighted terrain surfaces and Fixed Scheme is the only algorithm which can be applied for all tested datasets except EAR-Oracle. The results are shown in Figure 9. From the results, we observe that: (1) EAR-Oracle has consistent performance on both weighted and unweighted terrain surfaces. (2) The query time of EAR-Oracle is orders of magnitude less than those of the on-the-fly algorithms. (3) The building time and space consumption of EAR-Oracle are orders of magnitude less than SE-Oracle. (4) All tested algorithms have very small practical relative errors (i.e., less than 0.03).
- 5.2.3 Discussion on Benefits of Using EAR-Oracle This section discusses the advantages of using EAR-Oracle over other algorithms. In this discussion, we keep feeding queries to each algorithm. For each on-the-fly algorithm, its total time cost is calculated as the total query processing time. For each index-based algorithm, its total time cost is calculated as the sum of its building time and the total query processing time. For each index-based algorithm, we also considered the comparison with the fastest on-the-fly algorithm Fixed Scheme and reported its warm-up query number which is the minimum number of queries such that the

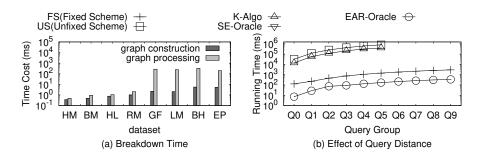


Fig. 13. Breakdown Time and Effect of Query Distance

index-based algorithm achieves smaller total time cost than *Fixed Scheme*. Based on our results on RobinsonMountain dataset, the warm-up query number of *EAR-Oracle* is 2,187 which is significantly smaller than that of *SE-Oracle* (which is 147,382). This implies that the cost of building *EAR-Oracle* could be amortized by a moderate number of queries and it is worthwhile to build *EAR-Oracle*. We also obtained similar observations on other datasets and they are omitted here for the sake of limited space.

6 Conclusion

In this paper, we proposed a highway network-based indexing structure for answering the arbitrary point-to-arbitrary point distance query on the terrain surface. It achieved state-of-the-art performances in terms of the building time, space consumption, query time and distance error. Remarkably, it could scale up to million-scale terrain surfaces where all existing indexing-based algorithms could not due to their prohibitively large building time and space consumption. It significantly outperforms all on-the-fly algorithms in terms of query time.

Acknowledgments

We are grateful to the anonymous reviewers for their constructive comments on this paper. Bo Tang and Bo Huang were supported by Shenzhen Fundamental Research Program (Grant No. 20220815112848002) and a research gift from Huawei. Victor Junqiu Wei and Bo Huang were partly supported by PolyU internal fund (1-BD47) under the research project (P0039657) of the Hong Kong Polytechnic University. Raymond Chi-Wing Wong was supported by PRP/026/21FX.

References

- [1] A. Al-Badarneh, H. Najadat, and A. Alraziqi. 2012. A classifier to detect tumor disease in MRI brain images. In *The international conference series on Advances in Social Network Analysis and Mining (ASONAM)*. 784–787.
- [2] Lyudmil Aleksandrov, Hristo N Djidjev, Hua Guo, Anil Maheshwari, Doron Nussbaum, and Jörg-Rüdiger Sack. 2010. Algorithms for approximate shortest path queries on weighted polyhedral surfaces. In *Discrete & Computational Geometry*. 762–801.
- [3] Lyudmil Aleksandrov, Hristo N Djidjev, Hua Guo, Anil Maheshwari, Doron Nussbaum, and Jörg-Rüdiger Sack. 2010. Algorithms for approximate shortest path queries on weighted polyhedral surfaces. In *Discrete & Computational Geometry*. 762–801.
- [4] Lyudmil Aleksandrov, Anil Maheshwari, and J-R Sack. 2005. Determining approximate shortest paths on weighted polyhedral surfaces. *Journal of ACM*, 25–53.
- [5] Paul B Callahan and S Rao Kosaraju. 1995. A decomposition of multidimensional point sets with applications to k-nearest-neighbors and n-body potential fields. *Journal of ACM*, 67–90.

- [6] Marcel Campen, Martin Heistermann, and Leif Kobbelt. 2013. Practical Anisotropic Geodesy. *Comput. Graph. Forum*, 63–71.
- [7] Nathaniel Chaney, Laura Torres-Rojas, and Jason Simon. 2021. Leveraging clustering and geostatistics to improve the modeling of sub-grid land-atmosphere interactions in Earth system models. In *EGU General Assembly Conference Abstracts*. EGU21–14039.
- [8] Jindong Chen and Yijie Han. 1990. Shortest paths on a polyhedron. In *International Symposium on Computational Geometry* (SoCG). 360–369.
- [9] Paolo Cignoni, Marco Callieri, Massimiliano Corsini, Matteo Dellepiane, Fabio Ganovelli, and Guido Ranzuglia. 2008. MeshLab: an Open-Source Mesh Processing Tool. In Eurographics Italian Chapter Conference, Vittorio Scarano, Rosario De Chiara, and Ugo Erra (Eds.). The Eurographics Association. https: //doi.org/10.2312/LocalChapterEvents/ItalChap/ItalianChapConf2008/129-136
- [10] Keenan Crane, Marco Livesu, Enrico Puppo, and Yipeng Qin. 2020. A Survey of Algorithms for Geodesic Paths and Distances. *arXiv preprint arXiv:2007.10430* (2020).
- [11] Ke Deng, Heng Tao Shen, Kai Xu, and Xuemin Lin. 2006. Surface k-NN query processing. In *IEEE International Conference on Data Engineering (ICDE)*. 78.
- [12] Ke Deng and Xiaofang Zhou. 2004. Expansion-based algorithms for finding single pair shortest path on surface. In *International Conference on Web and Wireless Geographical Information Systems (WWGIS)*. 151–166.
- [13] Ke Deng, Xiaofang Zhou, Heng Tao Shen, Qing Liu, Kai Xu, and Xuemin Lin. 2008. A multi-resolution surface distance model for k-NN query processing. ACM International Journal on Very Large Data Bases (VLDBJ), 1101–1119.
- [14] Brett G Dickson and Paul Beier. 2007. Quantifying the influence of topographic position on cougar (Puma concolor) movement in southern California, USA. *Journal of Zoology*, 270–277.
- [15] Hristo N Djidjev and Christian Sommer. 2011. Approximate distance queries for weighted polyhedral surfaces. In *The European Symposium on Algorithms (ESA)*. 579–590.
- [16] Robert Geisberger, Peter Sanders, Dominik Schultes, and Daniel Delling. 2008. Contraction hierarchies: Faster and simpler hierarchical routing in road networks. In *Experimental Algorithms*.
- [17] Robert Geisberger, Peter Sanders, Dominik Schultes, and Christian Vetter. 2012. Exact routing in large road networks using contraction hierarchies. *Transportation Science* (2012).
- [18] Wei Hu. 2008. Co-location Pattern Discovery. Springer US, 98–103.
- [19] Bo Huang, Victor Junqiu Wei, Raymond Chi-Wing Wong, and Bo Tang. 2022. On Efficient Indexing for Distance Queries between Arbitrary Points on Terrain Surface (Technical Report). https://github.com/ItakEjgo/weighted_distance_oracle/tree/master/technicalreport
- [20] S. A. Huettel, A. W. Song, and G. McCarthy. 2004. Functional magnetic resonance imaging. In *Sinauer Associates*.
- [21] Takashi Kanai and Hiromasa Suzuki. 2000. Approximate shortest path on a polyhedral surface based on selective refinement of the discrete graph and its applications. In *Proceedings Geometric Modeling and Processing* 2000. Theory and Applications (GMPTA). 241–250.
- [22] Manohar Kaul, Raymond Chi-Wing Wong, and Christian S Jensen. 2015. New lower and upper bounds for shortest distance queries on terrains. ACM International Conference on Very Large Data Bases (VLDB), 168–179.
- [23] Manohar Kaul, Raymond Chi-Wing Wong, Bin Yang, and Christian S Jensen. 2013. Finding shortest paths on terrains by killing two birds with one stone. In *ACM International Conference on Very Large Data Bases* (VLDB). 73–84.
- [24] Stephen Kiazyk, Sébastien Loriot, and Éric Colin de Verdière. 2021. Triangulated Surface Mesh Shortest Paths. In CGAL User and Reference Manual. CGAL Editorial Board. https://doc.cgal.org/5.3/Manual/packages.html# PkgSurfaceMeshShortestPath
- [25] M. Kortgen, G. J. Park, M. Novotni, and R. Klei. 2003. 3D shape matching with 3D shape contexts. In *Central European Seminar on Computer Graphics (CESCG)*. 5–17.
- [26] Mark Lanthier, Anil Maheshwari, and J-R Sack. 2001. Approximating shortest paths on weighted polyhedral surfaces. *Algorithmica*, 527–562.
- [27] Lik-Hang Lee, Zijun Lin, Rui Hu, Zhengya Gong, Abhishek Kumar, Tangyao Li, Sijia Li, and Pan Hui. 2021. When Creators Meet the Metaverse: A Survey on Computational Arts. ArXiv abs/2111.13486 (2021). https://arxiv.org/abs/2111.13486
- [28] Lik-Hang Lee, Tristan Braud, Pengyuan Zhou, Lin Wang, Dianlei Xu, Zijun Lin, Abhishek Kumar, Carlos Bermejo, and Pan Hui. 2021. All One Needs to Know about Metaverse: A Complete Survey on Technological Singularity, Virtual Ecosystem, and Research Agenda. *ArXiv* abs/2110.05352 (2021).
- [29] Lian Liu and Raymond Chi-Wing Wong. 2011. Finding shortest path on land surface. In ACM Conference on Management of Data (SIGMOD). 433–444.

- [30] Anders Mårell, John P Ball, and Annika Hofgaard. 2002. Foraging and movement paths of female reindeer: insights from fractal analysis, correlated random walks, and Lévy flights. *Canadian Journal of Zoology*, 854–865.
- [31] Joseph SB Mitchell, David M Mount, and Christos H Papadimitriou. 1987. The discrete geodesic problem. *SIAM J. Comput.*, 647–668.
- [32] Zaw Lin Oo and Mya Sandar Kyin. 2020. Discovery and comparative study on spatial co-location and association rule mining of spatial data mining. *International Journal for Advance Research and Development* (2020), 16–19.
- [33] L Tiina Sarjakoski, Pyry Kettunen, Hanna-Marika Flink, Mari Laakso, Mikko Rönneberg, and Tapani Sarjakoski. 2012. Analysis of verbal route descriptions and landmarks for hiking. *Personal and Ubiquitous Computing*, 1001–1011.
- [34] Cyrus Shahabi, Lu-An Tang, and Songhua Xing. 2008. Indexing land surface for efficient knn query. In ACM International Conference on Very Large Data Bases (VLDB). 1020–1031.
- [35] J. Shotton, J. Winn, C. Rother, and A. Criminisi. 2006. Textonboost: Joint appearance, shape and context modeling for multi-class object recognition and segmentation. In *European Conference on Computer Vision* (ECCV). 1–15.
- [36] Michiel H. M. Smid. 2018. The Well-Separated Pair Decomposition and Its Applications. In *Handbook of Approximation Algorithms and Metaheuristics, Second Edition, Volume 2: Contemporary and Emerging Applications, Chapter 4.* Chapman and Hall/CRC.
- [37] United States Geological Survey. 2021. 3D Elevation Program 1 arc-second Digital Elevation Model. In *United States Geological Survey*. Distributed by OpenTopography. https://doi.org/10.5069/G98K778D
- [38] The CGAL Project. 2021. CGAL User and Reference Manual. CGAL Editorial Board. https://doc.cgal.org/5.3/Manual/packages.html
- [39] Nguyet Tran, Michael J Dinneen, and Simone Linz. 2020. Close Weighted Shortest Paths on 3D Terrain Surfaces. In *The ACM SIGSPATIAL International Conference on Advances in Geographic Information Systems* 2021 (SIGSPATIAL). 597–607.
- [40] Chuyuan Wang, Yubin Li, Soe W Myint, Qunshan Zhao, and Elizabeth A Wentz. 2019. Impacts of spatial clustering of urban land cover on land surface temperature across Köppen climate zones in the contiguous United States. *Landscape and urban planning* 192 (2019), 103668.
- [41] Victor Junqiu Wei, Raymond Chi-Wing Wong, Cheng Long, David M. Mount, and Hanan Samet. 2022. Proximity Queries on Terrain Surface. *ACM Trans. Database Syst.* 47, 4 (2022), 15:1–15:59. https://doi.org/10. 1145/3563773
- [42] Victor Junqiu Wei, Raymond Chi-Wing Wong, Cheng Long, and David M. Mount. 2017. Distance Oracle on Terrain Surface. In *ACM Conference on Management of Data* (SIGMOD). 1211–1226.
- [43] Shi-Qing Xin and Guo-Jin Wang. 2009. Improving Chen and Han's Algorithm on the Discrete Geodesic Problem. *ACM Transactions on Graphics (TOG)*, 104:1–104:8.
- [44] S. Xing, C. Shahabi, and B. Pan. 2009. Continuous monitoring of nearest neighbors on land surface. In ACM International Conference on Very Large Data Bases (VLDB). 1114–1125.
- [45] D. Yan, Z. Zhao, and W. Ng. 2012. Monochromatic and bichromatic reverse nearest neighbor queries on land surfaces. In *The Conference on Information and Knowledge Management (CIKM)*. 942–951.

Received April 2022; revised July 2022; accepted August 2022